AFB/PPRC.34/22



AFB/PPRC.34/22 11 September 2024

Adaptation Fund Board Project and Programme Review Committee Thirty third Meeting Bonn, Germany, 8-9 October 2024

Agenda Item 4h)

## PROPOSAL FOR TUNISIA

## Background

1. The Operational Policies and Guidelines (OPG) for Parties to Access Resources from the Adaptation Fund (the Fund), adopted by the Adaptation Fund Board (the Board), state in paragraph 45 that regular adaptation project and programme proposals, i.e. those that request funding exceeding US\$ 1 million, would undergo either a one-step, or a two-step approval process. In case of the one-step process, the proponent would directly submit a fully-developed project proposal. In the two-step process, the proponent would first submit a brief project concept, which would be reviewed by the Project and Programme Review Committee (PPRC) and would have to receive the endorsement of the Board. In the second step, the fully-developed project/programme document would be reviewed by the PPRC, and would ultimately require the Board's approval.

2. The Templates approved by the Board (Annex 5 of the OPG, as amended in March 2016) do not include a separate template for project and programme concepts but provide that these are to be submitted using the project and programme proposal template. The section on Adaptation Fund Project Review Criteria states:

For regular projects using the two-step approval process, only the first four criteria will be applied when reviewing the 1st step for regular project concept. In addition, the information provided in the 1st step approval process with respect to the review criteria for the regular project concept could be less detailed than the information in the request for approval template submitted at the 2nd step approval process. Furthermore, a final project document is required for regular projects for the 2nd step approval, in addition to the approval template.

- 3. The first four criteria mentioned above are:
  - (i) Country Eligibility,
  - (ii) Project Eligibility,
  - (iii) Resource Availability, and
  - (iv) Eligibility of NIE/MIE.
- 4. The fifth criterion, applied when reviewing a fully-developed project document, is: (v) Implementation Arrangements.

5. It is worth noting that at the twenty-second Board meeting, the Environmental and Social Policy (ESP) of the Fund was approved and at the twenty-seventh Board meeting, the Gender Policy (GP) of the Fund was also approved. Consequently, compliance with both the ESP and the GP has been included in the review criteria both for concept documents and fully-developed project documents. The proposal template was revised as well, to include sections requesting demonstration of compliance of the project/programme with the ESP and the GP.

6. At its seventeenth meeting, the Board decided (Decision B.17/7) to approve "Instructions for preparing a request for project or programme funding from the Adaptation Fund", contained in the Annex to document AFB/PPRC.8/4, which further outlines applicable review criteria for both concepts and fully-developed proposals. The latest version of this document was launched in conjunction with the revision of the Operational Policies and Guidelines in November 2013.

7. Based on the Board Decision B.9/2, the first call for project and programme proposals was issued and an invitation letter to eligible Parties to submit project and programme proposals to the Fund was sent out on April 8, 2010.

8. The following project concept document titled "Strengthening adaptive capacity and livelihood security in the most vulnerable oases of the Governate of Tozeur" was submitted for Tunisia by the World Food Programme (WFP), which is a Multilateral Implementing Entity of the Adaptation Fund.

9. This is the second submission of the project concept proposal using the two-step submission process.

10. It was first submitted as a project concept in advance of the forty-first meeting of the Board.

11. The current submission was received by the secretariat in time to be considered in the Forty-third Board meeting. The secretariat carried out a technical review of the project proposal, assigned it the diary number AF00000356, and completed a review sheet.

12. In accordance with a request to the secretariat made by the Board in its 10th meeting, the secretariat shared this review sheet with WFP, and offered it the opportunity of providing responses before the review sheet was sent to the PPRC.

13. The secretariat is submitting to the PPRC the summary and, pursuant to decision B.17/15, the final technical review of the project, both prepared by the secretariat, along with the final submission of the proposal in the following section. In accordance with decision B.25.15, the proposal is submitted with changes between the initial submission and the revised version highlighted.



## ADAPTATION FUND BOARD SECRETARIAT TECHNICAL REVIEW OF PROJECT/PROGRAMME PROPOSAL

PROJECT/PROGRAMME CATEGORY: PROJECT CONCEPT

ood security in the most vulnerable oases of the Governate of
ested Financing from Adaptation Fund (US Dollars): 9,999,469
viewer(s):

Technical Summary	The project "Strengthening adaptive capacity and livelihood security in the most vulnerable oases of the Governate of Tozeur" aims to reduce vulnerability to the effects of climate change and increase adaptive capacity in the most vulnerable oases of the Governorate of Tozeur. This will be done through the three components below:
	Component 1: Strengthening institutional and technical capacity for oasis management (USD 3,217,500);
	Component 2: Enhanced livelihoods for oasis communities through more efficient agrosystems (USD 4,244,800);
	Component 3: Improving knowledge management and the evidence base for oasis management (USD 879,800).
	Requested financing overview: Project/Programme Execution Cost: USD 874,000 Total Project/Programme Cost: USD 9,216,100 Implementing Fee: USD 783,369 Financing Requested: USD 9,999,469

The initial technical review raises several issues, such as lack of a sector-wide approach to governance and capacity building, uncertain knowledge generation and insufficiently demonstrated compliance with the AF ES and GP, as is discussed in the number of Clarification Requests (CRs) and Corrective Action Requests (CAF raised in the review.	
Date:	24 August 2023

Review Criteria	Questions	Comments
	<ol> <li>Is the country party to the Kyoto Protocol, or the Paris Agreement?</li> </ol>	Yes.
Country Eligibility	2. Is the country a developing country particularly vulnerable to the adverse effects of climate change?	<b>Yes.</b> Tunisia is a lower-middle income country with agriculture contributing about 10 per cent to the economy. The project region is experiencing a rise in maximum temperatures and reduction in precipitation contributing to increasing droughts. Climate modelling predicts increasing variability and increase in extreme events. In the southern areas, already common droughts are projected to become more frequent, reducing soil humidity, accelerating desertification, negatively impacting agricultural productivity and placing further pressure on limited groundwater resources. Oases are likely to be acutely affected, likely leading to a range of consequential socio-economic impacts, including reduced food security and economic development, yet fewer livelihood opportunities and an increase in conflict over already scarce resources.
	<ol> <li>Has the designated government authority for the Adaptation Fund endorsed the project/programme?</li> </ol>	Yes. As per the Endorsement letter dated 18 July 2023.
Project Eligibility	2. Does the length of the proposal amount to no more than Fifty pages for the project/programme concept, including its annexes?	<b>Yes.</b> The proposal, including two annexes, amounts to 49 pages.

3.	Does the project / programme support concrete adaptation actions to assist the country in addressing adaptive capacity to the adverse effects of climate change and build in climate resilience?	<b>Unclear.</b> The description of the degradation of oasis ecosystems contains a mix of elements of a diverse nature, resulting in an overall unclear picture. It seems evident that the main causes for oasis degradation are related to poor management and overexploitation. Climate change appears to be only an exacerbating factor.
		The proposal makes little distinction between the threats to the natural oasis ecosystems linked to underground rivers, and those "modern" oases that are fed with groundwater extracted from deep, non-renewable aquifers. In fact, the proposal glances over this distinction, not reflecting the fundamentally different issues related to these types both in terms of inherent value and in terms of sustainability of associated climate change adaptation actions. It appears that the "modern" oases are irreversibly jeopardizing a resource that may constitute a key climate change adaptation asset.
		The proposal is unclear with respect to the nature of the impacts of climate change. The constructed oasis ecosystems are considered on the same basis as the natural oases, while that equivalence is not demonstrated, and in fact unlikely. Further on p. 14- 15, it seems that (most of) these "modern" oases are illegal in some way.
		<b>CR 1:</b> Please clarify throughout the proposal the different issues, approaches and considerations specific to the different types of oases.
		The proposal contains no justification for the selection of the target oases other than that they have not been

	involved in other initiatives. It also does not justify why the "modern" oases, that appear to be actively undermining adaptive capacity of the project area, are not addressed.
	<b>CR 2:</b> Please clarify the justification for the selection of target oases.
	Climate change impact-related risks to oases are not sufficiently identified as opposed to other threats that are mentioned. Overall, the contribution of climate change impacts to the processes leading to oasis degradation cannot be determined, nor can the adequacy of the proposed adaptation activities that will be highly dependent on the simultaneous adoption of regular good management and natural resources use. As such, the extent to which the proposed activities constitute climate change adaptation activities cannot be determined.
	<b>CR 3:</b> Please clarify the climate change adaptation justification for the proposed activities as opposed to "business as usual" development interventions.
	The proposed component 1 aims at strengthening governance and institutional capacity, including at local levels, for the 29 targeted, traditional oases. The "modern" oases with evident significant governance issues are not directly targeted.
	<b>CR 4:</b> Please clarify how the project will credibly achieve improving governance in oasis management whilst not addressing some of the major governance issues such as being built and operating on the illicit extraction of groundwater from non-renewable aquifers.

	Output 1.2 intends to build institutional and technical
	capacity of national and subnational authorities and communities, but the proposal does not demonstrate what the capacity gaps are, nor how addressing those will result in improved management.
	<b>CR 5:</b> Please clarify the capacity gaps and how addressing those will invariably lead to improved management.
	The risk of wildfires that is described is one of poor water and soils management, in which climate change may only play a marginal contributing or exacerbating role. The potential effect of climate change adaptation measures in this context is equally marginal. The claimed impacts of these fires are not specific or substantiated. No information (such as damage assessments, trends in losses, etc.) is provided on the extent of the problem.
	<b>CR 6:</b> Please clarify the problem of wildfires and the related impact of climate change.
	The definition of 'agroecology' as used in the proposal does not seem to be in line with commonly agreed definitions such as e.g. that of FAO. Being a key concept, this should be clarified and the proposal amended accordingly to reflect the concept accurately.
	<b>CR 7:</b> Please clarify the concept of "agroecology" in the proposal.
4. Does the project / programme provide economic, social and environmental benefits, particularly to vulnerable communities, including gender	<b>Unclear.</b> The description of direct economic benefits is limited to the cost-effectiveness discussion. The indirect

negative impacts	hile avoiding or mitigating in compliance with the d Social Policy and Gender ?	<ul> <li>economic benefits are claimed to be derived from the restoration of oasis agroecosystems while that is not an envisaged outcome of the project. None of the project activities will lead to remediation of e.g. soils affected by salinisation.</li> <li>CR 8: Please clarify the economic benefits of the project.</li> <li>The proposal refers to "invasive alien species" halophytes that cause fire hazards but provides no further information. Eradication of such species is often complex and requires a tailored approach, also as it typically caries considerable environmental risks. The proposal claims environmental benefits of "conservation of indigenous plant biodiversity" without any reference to such elsewhere in the proposal. The same applies to the claimed protection of birds, "particularly breeding pairs".</li> <li>CR 9: Please clarify the nature of the invasive alien species and demonstrate the feasibility of their eradication as a preferred approach over prevention of their proliferation through improved management of irrigation and soils affected by salinisation.</li> <li>The activities of Component 2 are mostly unidentified sub-projects, some may still be further identified during the development of the full proposal, others are so by design. However, the proposal does not acknowledge the USPs, provides no justification for their use and does not acknowledge the associated uncertainties in the risks identification. As such, the claimed benefits of the USPs are not demonstrated.</li> </ul>
------------------	--	---

	<b>CR 10:</b> Please clarify the use of USPs and their benefits.
5. Is the project / programme cost effective?	<b>Unclear.</b> The link between direct and indirect beneficiaries is unclear, and the numbers vary considerably between the different delegations (p. 18-19).
	<b>CR 11:</b> Please clarify the number of beneficiaries.
	The project will involve 29 traditional oases, i.e. those dependent on underground rivers. It is unclear if this involves all the oases in the project area of this type, and, if not, how they were selected.
	<b>CR 12:</b> Please clarify the selection of target oases and how this compares to the total number of oases in the project area, including those depending on extraction from deep, non-renewable aquifers.
	The cost-benefit analysis presented in Section II.C lacks essential information to be able to appreciate its relevance. Modelling is typically used to reduce uncertainties but in this case none of the assumptions used are presented, nor are there are many details on the methodology. In addition, the link between project outcomes and claimed benefits needs clarification as described above. The presented quantification of project benefits is without much meaning. The cost effectiveness is not demonstrated from a sustainability point of view.
	<b>CR 13:</b> Please clarify if the project is cost-effective and substantiate the findings in a verifiable manner.

6. Is the project / programme consistent with national or sub-national sustainable development strategies, national or sub-national development plans, poverty reduction strategies, national communications and adaptation programs of action and other relevant instruments?	<b>Yes.</b> The relevant strategies and plans have been outlined, as has the project's alignment.
7. Does the project / programme meet the relevant national technical standards, where applicable, in compliance with the Environmental and Social Policy of the Fund?	<ul> <li>No.</li> <li>The section is limited to the presentation of three pieces of legislation rather than national technical standards. The relevance of the 48 year old Water Code is unclear, the more given the information presented on the widespread and seemingly tolerated non-compliance with said code.</li> <li>CAR 1: Please identify the national technical standards relevant to all project activities, including the USPs, and state compliance in a logical manner.</li> </ul>
8. Is there duplication of project / programme with other funding sources?	<ul> <li>Unclear.</li> <li>The analysis presented provides little information on the risk of overlap and focuses on opportunities for synergy. The proposal makes no reference to the AF project "Climate changes adaptation project in oasis zones – PACC-ZO" implemented by the NIE in Morocco.</li> <li>CR 14: Please clarify the risk of duplication with other funding sources and consider integrating lessons learned from other relevant projects on oases in the region.</li> </ul>
9. Does the project / programme have a learning and knowledge management component to capture and feedback lessons?	Yes. Output 3.1 includes as 'indicative activity' the operationalisation of the project's monitoring and

	<ul> <li>evaluation plan. This is to be covered by implementation and execution fees, and not included as a project activity.</li> <li>CR 15: Please adjust the monitoring and evaluation activities to reflect the proper funding allocation.</li> <li>That same output includes the development of an information portal. One of the criteria for the selection of the 29 target oases is their exclusion from other initiatives.</li> <li>CR 16: Please clarify the need for a dedicated information portal and why the preferable option of integration with such portals of the other initiatives is not considered.</li> <li>Output 3.2 focusses on dissemination of good practice knowledge for adaptation to be developed under the project. However, there seems to be a very limited knowledge gap on such good practice as adaptation will – to a large extent – consist of applying known practices and principles of good oasis management.</li> <li>CR 17: Please clarify the potential for generation of good practice information as a concrete project outcome and how that addresses clearly identified knowledge gaps that transcend the uncertainties of</li> </ul>
	the particular project locations.
10. Has a consultative process taken place, and has it involved all key stakeholders, and vulnerable groups, including gender considerations in compliance with the Environmental and Social Policy and Gender Policy of the Fund?	Unclear. The relevant section of the proposal includes a description of the consultation process followed, as well as a brief description of some of the findings and how these were integrated in the project design.

	<ul> <li>However, there is no information to suggest that the consultations took gender considerations into account or that all key stakeholders were included.</li> <li>CR 18: Please clarify the gender aspects and comprehensive inclusion of key stakeholders in the consultation process.</li> </ul>
11. Is the requested financing justified on the basis of full cost of adaptation reasoning?	<ul> <li>Unclear.</li> <li>The relevant section of the proposal states that the government has limited capacity to implement tangible adaptation solutions. However, from the proposal it is clear that there are also significant capacity and governance gaps with regular management and sustainable use of the oases and of the different sources of water. The proposal does not clearly state how or if that basic capacity will be developed as well, a precondition for effective adaptation management.</li> <li>CR 19: Please clarify how the project will build all the required capacity, including governance aspects, for sustainable, adaptation-focused oases management.</li> <li>A considerable body of literature on many aspects of sustainable Saharan oasis management – including that of irrigation, climate change impacts, livelihoods etc. – in general and specific to Tunisia exists.</li> <li>CR 20: Please clarify the specific knowledge gaps the project would address and how such new knowledge will address the problems.</li> </ul>
12. Is the project / program aligned with AF's results framework?	Unclear.

	The project objective indicators listed in Table 10 appear to lack alignment with both the components as described in section II.A of the proposal and the corresponding Fund Outcome Indicators. E.g., the description of component 1 does not include the policy development that is used as indicator in Table 10. <b>CR 21:</b> Please clarify the indicators used in the part of the proposal demonstrating alignment with the AF results framework.
13. Has the sustainability of the project/programme outcomes been taken into account when designing the project?	Yes. The sustainability of the proposed project interventions was taken into account when designing the project. However, the claimed sustainability is questionable as the basis on which it relies is of questionable sustainability. A key sustainability issue in the sector is that of governance, which is mentioned as a major problem, as reflected e.g. in the unsustainable extraction of non-renewable groundwater resources. It is unclear how governance issues could be addressed only for parts of the sector. <b>CR 22:</b> Please clarify how the governance issues will be addressed by the project in a way that is adequate and sufficient to ensure sustainability.
14. Does the project / programme provide an overview of environmental and social impacts / risks identified, in compliance with the Environmental and Social Policy and Gender Policy of the Fund?	Unclear. In Section II.E of the proposal is stated "Given the small scale of the project's interventions as well as their focus on strengthening the country's capacity for improved climate resilience, Environmental Impact Assessments (EIAs) are not expected to be necessary for any of the planned interventions." (p.30). This is

not in compliance with the ESP which requires impact assessments for all identified risks, commensurate to the risks.
The Section II.K does include the findings of the identification of risks for the 15 ESP principles. At this stage, identification of all environmental and social risks is required. It is unclear how the conclusion was reached that the project will have "minimal or no adverse environmental or social risks and/or impacts".
<b>CAR 2:</b> Please identify environmental and social risks of the project activities in line with the AF ESP and GP.
The activities of component 2 are mostly unidentified. This seems to some extent due to the fact that this is a concept note and some of those activities are expected to be further identified during full proposal preparation. Others though are likely to remain as unidentified sub-projects.
<b>CAR 3:</b> Please comply with the AF Guidance on the use of USPs.
There is no information presented suggesting that the ESP risks identification adequately took into consideration gender-differentiated aspects. Elsewhere in the proposal there is a reference to a gender analysis that was carried out but there is little information on its findings.
<b>CR 23:</b> Please clarify that and how gender considerations were taken into account in the environmental and social risks identification.

		The project is not categorized.
		<b>CAR 4:</b> Please assign a category to the project in line with the ESP.
Resource Availability	<ol> <li>Is the requested project / programme funding within the cap of the country?</li> </ol>	Yes.
	<ol> <li>Is the Implementing Entity Management Fee at or below 8.5 per cent of the total project/programme budget before the fee?</li> </ol>	<b>Yes.</b> The Implementing Entity Management Fee is at 8.5 per cent of the total project budget before the fee.
	3. Are the Project/Programme Execution Costs at or below 9.5 per cent of the total project/programme budget (including the fee)?	Yes. The Project Execution Costs are at 9.5 per cent of the total project budget.
Eligibility of IE	<ol> <li>Is the project/programme submitted through an eligible Implementing Entity that has been accredited by the Board?</li> </ol>	Yes.
Implementation Arrangements	<ol> <li>Is there adequate arrangement for project / programme management, in compliance with the Gender Policy of the Fund?</li> </ol>	n/a at concept stage
	2. Are there measures for financial and project/programme risk management?	n/a at concept stage
	3. Are there measures in place for the management of for environmental and social risks, in line with the Environmental and Social Policy and Gender Policy of the Fund?	n/a at concept stage
	4. Is a budget on the Implementing Entity Management Fee use included?	n/a at concept stage
	5. Is an explanation and a breakdown of the execution costs included?	n/a at concept stage
	6. Is a detailed budget including budget notes included?	n/a at concept stage
	7. Are arrangements for monitoring and evaluation clearly defined, including budgeted M&E plans and	n/a at concept stage

sex-disaggregated data, targets and indicators, in compliance with the Gender Policy of the Fund?	
8. Does the M&E Framework include a break-down of how implementing entity IE fees will be utilized in the supervision of the M&E function?	n/a at concept stage
9. Does the project/programme's results framework align with the AF's results framework? Does it include at least one core outcome indicator from the Fund's results framework?	n/a at concept stage
10. Is a disbursement schedule with time-bound milestones included?	n/a at concept stage



## ADAPTATION FUND BOARD SECRETARIAT TECHNICAL REVIEW OF PROJECT/PROGRAMME PROPOSAL

PROJECT/PROGRAMME CATEGORY: PROJECT CONCEPT

Country/Region:	Tunisia	
Project Title:	Strengthening adaptive capacity and livelihood security in the most vulnerable oases of the Governate of	
	Tozeur	
Thematic Focal A	rea: Multisector	
Implementing Ent	ity: World Food Programme	
<b>Executing Entities</b>	s: Ministry of Environment	
AF Project ID:	AF00000356	
IE Project ID:	Requested Financing from Adaptation Fund (US Dollars): 9,997,000	
Reviewer and cor	ntact person: Dirk Lamberts Co-reviewer(s):	
IE Contact Persor		
Technical	The project "Strengthening adaptive capacity and livelihood security in the most vulnerable oases of the	
Summary	Governate of Tozeur" aims to reduce vulnerability to the effects of climate change and increase adaptive capaci	
	in the most vulnerable oases of the Governorate of Tozeur. This will be done through the three components	
	below:	
	Component 1: Institutional capacity building (USD 1,475,000);	
	Component 2: Concrete adaptation projects (USD 6,170,000);	

<u>Component 3</u>: Data, knowledge and communication management (USD 675,000).

Requested financing overview: Project/Programme Execution Cost: USD 889,000 Total Project/Programme Cost: USD 9,209,000 Implementing Fee: USD 788,000 Financing Requested: USD 9,997,000

	The initial technical review raised several issues, such as lack of a sector-wide approach to governance and capacity building, uncertain knowledge generation and insufficiently demonstrated compliance with the AF ESP and GP, as is discussed in the number of Clarification Requests (CRs) and Corrective Action Requests (CARs) raised in the review.
	This second (and final) technical review finds that the proposal has been considerably strengthened and that the CRs and CARs have been sufficiently addressed for this stage.
Date:	16 May 2024

Review Criteria	Questions	Comments Initial Technical Review (Aug. 2023)	Comments Second Technical Review (May 2024)
Review Criteria	Questions         1. Is the country party to the Kyoto Protocol, or the Paris Agreement?         2. Is the country a developing country particularly vulnerable to the adverse effects of climate change?		
		are projected to become more frequent, reducing soil humidity, accelerating desertification, negatively impacting agricultural productivity and placing further pressure on limited groundwater	

1. Has the designated government authority for the Adaptation Fund endorsed the project/programme?       Yes.       As per the Endorsement letter dated 18 July 2023.       -         2. Does the length of the proposal amount to no more than Fifty pages for the project/programme concept, including its annexes?       Yes.       No.         3. Does the project / programme support concrete adaptation actions to assist the country in addressing adaptive capacity to the adverse effects of climate change and build in climate resilience?       Unclear.       No.         The description of the degradation actions to assist the country in addressing adaptive capacity to the adverse offects of climate change and build in climate resilience?       Unclear.       The description of the degradation of a diverse nature, resulting in an overall unclear picture. It seems evident that the main causes for oasis degradation are related to poor management and overexploitation. Climate change appears to be only an exacerbating factor.       CR 3: Cleared.         The proposal makes little distinction between the threats to       The proposal makes little       As per the information provided in the proposal.			resources. Oases are likely to be acutely affected, likely leading to a range of consequential socio- economic impacts, including reduced food security and economic development, yet fewer livelihood opportunities and an increase in conflict over already scarce resources.	
Project Eligibilityamount to no more than Fifty pages for the project/programme concept, including its annexes?The proposal, including two annexes, amounts to 49 pages.The proposal, including its annexes, amounts to 54 pages.Project Eligibility3. Does the project / programme support concrete adaptation actions to assist the country in addressing adaptive capacity to the adverse effects of climate change and build in climate resilience?Unclear. The description of the degradation of oasis ecosystems contains a mix of elements of a diverse nature, resulting in an overall unclear picture. It seems evident that the main causes for oasis degradation are related to poor management and overexploitation. Climate change appears to be only an exacerbating factor.CR 3: Cleared. As per the information provided in the proposal and the response sheet.		authority for the Adaptation Fund endorsed the	As per the Endorsement letter	-
Project Eligibility3. Does the project / programme support concrete adaptation actions to assist the country in addressing adaptive capacity to 		amount to no more than Fifty pages for the project/programme concept,	The proposal, including two	The proposal, including its
the natural oasis ecosystemsAs per the information provided inlinked to underground rivers, andthe proposal and the response	Project Eligibility	support concrete adaptation actions to assist the country in addressing adaptive capacity to the adverse effects of climate change and build in climate	The description of the degradation of oasis ecosystems contains a mix of elements of a diverse nature, resulting in an overall unclear picture. It seems evident that the main causes for oasis degradation are related to poor management and overexploitation. Climate change appears to be only an exacerbating factor. The proposal makes little distinction between the threats to the natural oasis ecosystems	The proposal focuses on the traditional oases. <b>CR 2: Cleared.</b> As per the information provided in the proposal. <b>CR 3: Cleared.</b> As per the information provided in the proposal and the response sheet. <b>CR 4: Cleared.</b> As per the information provided in

	with groundwater extracted from deep, non-renewable aquifers. In fact, the proposal glances over this distinction, not reflecting the fundamentally different issues related to these types both in terms of inherent value and in terms of sustainability of associated climate change adaptation actions. It appears that the "modern" oases are irreversibly jeopardizing a resource that may constitute a key climate change adaptation asset.	<ul> <li>CR 5: Cleared.</li> <li>As per the information provided in the proposal.</li> <li>CR 6: Cleared.</li> <li>The topic has been removed from the proposal.</li> <li>CR 7: Cleared.</li> <li>As per the information provided in the proposal.</li> </ul>
	The proposal is unclear with respect to the nature of the impacts of climate change. The constructed oasis ecosystems are considered on the same basis as the natural oases, while that equivalence is not demonstrated, and in fact unlikely. Further on p. 14-15, it seems that (most of) these "modern" oases are illegal in some way.	
	<b>CR 1:</b> Please clarify throughout the proposal the different issues, approaches and considerations specific to the different types of oasis.	
	The proposal contains no justification for the selection of the target oases other than that they have not been involved in other initiatives. It also does not justify	

why the "modern" oases, that	
appear to be actively undermining	
adaptive capacity of the project	
area, are not addressed.	
CR 2: Please clarify the justification	
for the selection of target oases.	
Climate change impact-related	
risks to oases are not sufficiently	
identified as opposed to other	
threats that are mentioned. Overall,	
the contribution of climate change	
impacts to the processes leading to	
oasis degradation cannot be	
determined, nor can the adequacy	
of the proposed adaptation	
activities that will be highly	
dependent on the simultaneous	
adoption of regular good	
management and natural	
resources use. As such, the extent	
to which the proposed activities	
constitute climate change	
adaptation activities cannot be	
determined.	
CR 3: Please clarify the climate	
change adaptation justification for	
the proposed activities as opposed	
to "business as usual" development	
interventions.	
The proposed component 1 aims at	
strengthening governance and	
institutional capacity, including at	

Level Levels for the OO terms to d
local levels, for the 29 targeted,
traditional oases. The "modern"
oases with evident significant
governance issues are not directly
targeted.
<b>CR 4:</b> Please clarify how the
project will credibly achieve
improving governance in oasis
management whilst not addressing
some of the major governance
issues such as being built and
operating on the illicit extraction of
groundwater from non-renewable
aquifers.
Output 1.2 intends to build
institutional and technical capacity
of national and subnational
authorities and communities, but
the proposal does not demonstrate
what the capacity gaps are, nor
how addressing those will result in
improved management.
<b>CR 5:</b> Please clarify the capacity
gaps and how addressing those
will invariably lead to improved
management.
The risk of wildfires that is
described is one of poor water and
soils management, in which climate
change may only play a marginal
contributing or exacerbating role.
The potential effect of climate

	<ul> <li>change adaptation measures in this context is equally marginal. The claimed impacts of these fires are not specific or substantiated. No information (such as damage assessments, trends in losses, etc.) is provided on the extent of the problem.</li> <li>CR 6: Please clarify the problem of wildfires and the related impact of climate change.</li> <li>The definition of 'agroecology' as used in the proposal does not seem to be in line with commonly agreed definitions such as e.g. that of FAO. Being a key concept, this should be clarified and the proposal amended accordingly to reflect the concept accurately.</li> <li>CR 7: Please clarify the concept of "agroecology" in the proposal.</li> </ul>	
4. Does the project / programme provide economic, social and environmental benefits, particularly to vulnerable communities, including gender considerations, while avoiding or mitigating negative impacts, in compliance with the Environmental and Social Policy and Gender Policy of the Fund?	<b>Unclear.</b> The description of direct economic benefits is limited to the cost- effectiveness discussion. The indirect economic benefits are claimed to be derived from the restoration of oasis agroecosystems while that is not an envisaged outcome of the project. None of the project	CR 8: Cleared. As per the information provided in the proposal. CR 9: Cleared. The full proposal will benefit from further description and delineation of the term 'biodiversity' and possibly replacing with a term more specific to the agriculture context. Invasive species will be considered in the

activities will lead to remediation of	impact assessment for the project,
e.g. soils affected by salinisation.	and relevant guidance prepared for
	the USPs for inclusion in the
<b>CR 8:</b> Please clarify the economic	ESMP.
benefits of the project.	
	CR 10: Cleared. Please also see
The proposal refers to "invasive	CAR 3.
alien species" halophytes that	OAR 0.
cause fire hazards but provides no	
further information. Eradication of	
such species is complex and	
requires a tailored approach, also	
as it typically caries considerable	
environmental risks. It claims	
environmental benefits of	
"conservation of indigenous plant	
biodiversity" without any reference	
to such elsewhere in the proposal.	
The same applies to the claimed	
protection of birds, "particularly	
breeding pairs".	
<b>CR 9:</b> Please clarify the nature of	
the invasive alien species and	
demonstrate the feasibility of their	
2	
eradication as a preferred	
approach over prevention of their	
proliferation through improved	
management of irrigation and soils	
affected by salinisation.	
The activities of Component 2 are	
mostly unidentified sub-projects,	
some may still be further identified	
during the development of the full	
proposal, others are so by design.	
	<u> </u>

	However, the proposal does not acknowledge the USPs, provides no justification for their use and does not acknowledge the associated uncertainties in the risks identification. As such, the claimed benefits of the USPs are not demonstrated. <b>CR 10:</b> Please clarify the use of USPs and their benefits.	
5. Is the project / programme cost effective?	<ul> <li>Unclear.</li> <li>The link between direct and indirect beneficiaries is unclear, and the numbers vary considerably between the different delegations (p. 18-19).</li> <li>CR 11: Please clarify the number of beneficiaries.</li> <li>The project will involve 29 traditional oases, i.e. those dependent on underground rivers. It is unclear if this involves all the oases in the project area of this type, and, if not, how they were selected.</li> <li>CR 12: Please clarify the selection of target oases and how this compares to the total number of oases in the project area, including those depending on extraction from deep, non-renewable aquifers.</li> </ul>	CR 11: Cleared. As per the information provided in the proposal. CR 12: Cleared. As per the information provided in the proposal. CR 13: Cleared. The quantitative elements have been removed but will need to be presented in the full proposal, including for the USPs that constitute 74 per cent of the activities cost.

		1
	The cost-benefit analysis presented in Section II.C lacks essential information to be able to appreciate its relevance. Modelling is typically used to reduce uncertainties but in this case none of the assumptions used are presented, nor are there are many details on the methodology. In addition, the link between project outcomes and claimed benefits needs clarification as described above. The presented quantification of project benefits is without much meaning. The cost effectiveness is not demonstrated from a sustainability point of view. <b>CR 13:</b> Please clarify if the project is cost-effective and substantiate the findings in a verifiable manner.	
6. Is the project / programme consistent with national or sub- national sustainable development strategies, national or sub-national development plans, poverty reduction strategies, national communications and adaptation programs of action and other relevant instruments?	Yes. The relevant strategies and plans have been outlined, as has the project's alignment.	-
<ol> <li>Does the project / programme meet the relevant national technical standards, where</li> </ol>	<b>No.</b> The section is limited to the presentation of three pieces of	CAR 1: Partially cleared. <u>The full proposal will need to detail</u> <u>the requirements and how these</u>

	applicable, in compliance with the Environmental and Social Policy of the Fund?	<ul> <li>legislation rather than national technical standards. The relevance of the 48 year old Water Code is unclear, the more given the information presented on the widespread and seemingly tolerated non-compliance with said code.</li> <li>CAR 1: Please identify the national technical standards relevant to all project activities, including the USPs, and state compliance in a logical manner.</li> </ul>	will be met for the agriculture produce and food that the project will support to generate and market.
8.	Is there duplication of project / programme with other funding sources?	Unclear. The analysis presented provides little information on the risk of overlap and focuses on opportunities for synergy. The proposal makes no reference to the AF project "Climate changes adaptation project in oasis zones – PACC-ZO" implemented by the NIE in Morocco. CR 14: Please clarify the risk of duplication with other funding sources.	CR 14: Partially cleared. <u>The full proposal will need to</u> <u>elaborate on the risks of duplication</u> with other funding sources.
9.	Does the project / programme have a learning and knowledge management component to capture and feedback lessons?	Yes. Output 3.1 includes as 'indicative activity' the operationalisation of the project's monitoring and evaluation plan. This is to be covered by implementation and	CR 15: Cleared. As per the information provided in the proposal. CR 16: Cleared.

execution fees, and not included as a project activity.	As per the information provided in the proposal.
<b>CR 15:</b> Please adjust the monitoring and evaluation activities to reflect the proper funding allocation.	<b>CR 17: Cleared.</b> As per the information provided in the proposal and the response sheet.
That same output includes the development of an information portal. One of the criteria for the selection of the 29 target oases is their exclusion from other initiatives.	
<b>CR 16:</b> Please clarify the need for a dedicated information portal and why the preferable option of integration with such portals of the other initiatives is not considered.	
Output 3.2 focusses on dissemination of good practice knowledge for adaptation to be developed under the project. However, there seems to be a very limited knowledge gap on such good practice as adaptation will – to a large extent – consist of applying known practices and principles of good oasis management.	
<b>CR 17:</b> Please clarify the potential for generation of good practice information as a concrete project	

	outcome and how that addresses clearly identified knowledge gaps that transcend the uncertainties of the particular project locations.	
10. Has a consultative process taken place, and has it involved all key stakeholders, and vulnerable groups, including gender considerations in compliance with the Environmental and Social Policy and Gender Policy of the Fund?	Unclear. The relevant section of the proposal includes a description of the consultation process followed, as well as a brief description of some of the findings and how these were integrated in the project design. However, there is no information to suggest that the consultations took gender considerations into account or that all key stakeholders were included. <b>CR 18:</b> Please clarify the gender aspects and comprehensive inclusion of key stakeholders in the consultation process.	<b>CR 18: Cleared.</b> As per the updated information in the proposal.
11. Is the requested financing justified on the basis of full cost of adaptation reasoning?	Unclear. The proposal has no provisions for co-financing. The relevant section of the proposal states that the government has limited capacity to implement tangible adaptation solutions. However, from the proposal it is clear that there are also significant capacity and governance gaps with regular management and sustainable use	<ul> <li>CR 19: Cleared.</li> <li>As per the information provided in the proposal.</li> <li>CR 20: Cleared.</li> <li>As per the information provided in the proposal.</li> </ul>

	of the oases and of the different sources of water. The proposal does not clearly state how or if that basic capacity will be developed as well, a precondition for effective adaptation management. <b>CR 19:</b> Please clarify how the project will build all the required capacity, including governance aspects, for sustainable, adaptation-focused oases management. A considerable body of literature on many aspects of sustainable Saharan oasis management – including that of irrigation, climate change impacts, livelihoods etc. – in general and specific to Tunisia exists. <b>CR 20:</b> Please clarify the specific knowledge gaps the project would address and how such new knowledge will address the problems	
	problems.	
12. Is the project / program aligned with AF's results framework?	<b>Unclear.</b> The project objective indicators listed in Table 10 appear to lack alignment with both the components as described in section II.A of the proposal and the corresponding Fund Outcome Indicators. E.g., the description of	<b>CR 21: Cleared.</b> As per the information provided in the proposal.

	component 1 does not include the policy development that is used as indicator in Table 10. <b>CR 21:</b> Please clarify the indicators used in the part of the proposal demonstrating alignment with the AF results framework.	
13. Has the sustainability of the project/programme outcomes been taken into account when designing the project?	Yes. The sustainability of the proposed project interventions was taken into account when designing the project. However, the claimed sustainability is questionable as the basis on which it relies is of questionable sustainability. A key sustainability issue in the sector is that of governance, which is mentioned as a major problem, as reflected e.g. in the unsustainable extraction of non-renewable groundwater resources. It is unclear how governance issues could be addressed only for parts of the sector. <b>CR 22:</b> Please clarify how the governance issues will be addressed by the project in a way that is adequate and sufficient to ensure sustainability.	CR 22: Cleared. As per the information provided in the proposal and the response sheet.
14. Does the project / programme	Unclear.	CAR 2: Cleared.
provide an overview of environmental and social	In Section II.E of the proposal is stated "Given the small scale of the	The full proposal will reconsider the risks findings and present the

		· · · · ·
impacts / risks identified, in	project's interventions as well as	results of the corresponding
compliance with the	their focus on strengthening the	environmental and social impact
Environmental and Social	country's capacity for improved	assessments. In particular, it will
Policy and Gender Policy of the	climate resilience, Environmental	consider the ESP principles related
Fund?	Impact Assessments (EIAs) are not	to child labour, indigenous peoples,
	expected to be necessary for any	involuntary (economic)
	of the planned interventions."	resettlement, marginalized and
	(p.30). This is not in compliance	vulnerable groups, biodiversity
	with the ESP which requires impact	(beyond agrobiodiversity and in
	assessments for all identified risks,	and beyond activity locations), and
	commensurate to the risks.	agriculture and value chain related
		pollution. Anticipated desirable
	The Section II.K does include the	project outcomes do not negate
	findings of the identification of risks	risks of potential unwanted
	for the 15 ESP principles. At this	outcomes, such as is the case for
	stage, identification of all	heritage and lands and soil
	environmental and social risks is	conservation.
	required. It is unclear how the	
	conclusion was reached that the	CAR 3: Cleared. The use of USPs
	project will have "minimal or no	in the project or programme is
	adverse environmental or social	mostly implicitly justified
	risks and/or impacts".	Considering the fact that USPs
		constitute 74 per cent of the
	CAR 2: Please identify	activities cost, the justification in
	environmental and social risks of	the full proposal needs to describe
	the project activities in line with the	the specific benefits of not
	AF ESP and GP.	formulating an activity at that stage,
		including why that is preferable
	The activities of component 2 are	over the option and associated
	mostly unidentified. This seems to	benefits of a phased or
	some extent due to the fact that	programmatic approach. It should
	this is a concept note and some of	further elaborate how the USP
	those activities are expected to be	approach benefits outweigh the
	further identified during full	increased risk on non-compliance
		Increaced new on new compliance
	0	with the ESP and GP.
	proposal preparation. Others	· · · · · ·

		<ul> <li>though are likely to remain as unidentified sub-projects.</li> <li>CAR 3: Please comply with the AF Guidance on the use of USPs.</li> <li>There is no information presented suggesting that the ESP risks identification adequately took into consideration gender-differentiated aspects. Elsewhere in the proposal there is a reference to a gender analysis that was carried out but there is little information on its findings.</li> <li>CR 23: Please clarify that and how gender considerations were taken into account in the environmental and social risks identification.</li> <li>The project is not categorized.</li> <li>CAR 4: Please assign a category to the project in line with the ESP.</li> </ul>	CR 23: Cleared. The full proposal will further present gender- disaggregated data where relevant, as supported by the gender assessment. CAR 4: Cleared. Kindly note that the fully developed proposal should be categorised in line with the AF ESP and at project level.
Resource Availability	<ol> <li>Is the requested project / programme funding within the cap of the country?</li> </ol>	Yes.	-
	<ol> <li>Is the Implementing Entity Management Fee at or below 8.5 per cent of the total project/programme budget before the fee?</li> </ol>	<b>Yes.</b> The Implementing Entity Management Fee is at 8.5 per cent of the total project budget before the fee.	<b>No.</b> The Implementing Entity Fee is at 8.56 per cent of the total project budget before the fee.

	3. Are the Project/Programme	Yes.	No.
	Execution Costs at or below 9.5	The Project Execution Costs are at	The Project Execution Costs are at
	per cent of the total	9.5 per cent of the total project	9.65 per cent of the total project
	project/programme budget	budget.	budget.
	(including the fee)?	5	
Eligibility of IE	<ol> <li>Is the project/programme submitted through an eligible Implementing Entity that has been accredited by the Board?</li> </ol>	Yes.	•
	<ol> <li>Is there adequate arrangement for project / programme management, in compliance with the Gender Policy of the Fund?</li> </ol>	n/a at concept stage	
	<ol> <li>Are there measures for financial and project/programme risk management?</li> </ol>	n/a at concept stage	
Implementation Arrangements	3. Are there measures in place for the management of for environmental and social risks, in line with the Environmental and Social Policy and Gender Policy of the Fund?	n/a at concept stage	
	4. Is a budget on the Implementing Entity Management Fee use included?	n/a at concept stage	
	5. Is an explanation and a breakdown of the execution costs included?	n/a at concept stage	
	<ol><li>Is a detailed budget including budget notes included?</li></ol>	n/a at concept stage	
	<ol> <li>Are arrangements for monitoring and evaluation</li> </ol>	n/a at concept stage	


clearly defined, including budgeted M&E plans and sex- disaggregated data, targets and indicators, in compliance with the Gender Policy of the Fund?		
<ol> <li>Does the M&amp;E Framework include a break-down of how implementing entity IE fees will be utilized in the supervision of the M&amp;E function?</li> </ol>	n/a at concept stage	
9. Does the project/programme's results framework align with the AF's results framework? Does it include at least one core outcome indicator from the Fund's results framework?	n/a at concept stage	
10. Is a disbursement schedule with time-bound milestones included?	n/a at concept stage	

	ADAPTATION FUND	Deleted: <object>¶ ¶ ¶ ¶</object>
	PROPOSAL FOR SINGLE COUNTRY	
CONCEPTIOTE	FROFOSALTOR SINGLE COUNTRY	
PART I: PF	ROJECT INFORMATION	
,,Title of Project:	Strengthening adaptive capacity and livelihood security in the most vulnerable oases of the Governate of Tozeur	Deleted: →¶ ¶ <object></object>
Country:	Tunisia	
Thematic Focal Area:	Multi-sector projects	
Type of Implementing Entity:	Multilateral Implementing Entity	
Implementing Entity:	World Food Programme	
Executing Entities:	Ministry of Environment	
Amount of Financing Requested:	9 997 000, (in U.S Dollars Equivalent)	Deleted: 999 469
Project Formulation Grant Request (	available to NIEs only): Yes 🛛 No 🛛	
Amount of Requested financing for I	PFG: 0 USD (in U.S Dollars Equivalent)	
Letter of Endorsement (LOE) signed	Yes⊠ No □	
	ignated Authority (DA). The signatory DA must be on file with the n file check this page: <u>https://www.adaptation-fund.org/apply-</u>	
Stage of Submission:		
This concept has been submitted be	fore	Deleted:
$\Box$ This is the first submission ever of the	e concept proposal	Deleted: 🛛

Page **1** of **54** 

**v**...

### Project/Programme Background and Context:



Page 2 of 54

### Deleted: <object>General

Deleted: Geography¶ Tunisia is a North African Country situated along the southern shore of the Mediterranean Sea. It is the smallest country in North Africa occupies an area of approximately 164 000 km<sup>2</sup>, sharing land borders with Algeria to the west and Libya to the southeast (Figure 1<sup>1</sup>). It has an elongated shape, oriented from North to South, and can be considered to have several distinct geographic zones. These include a mountainous northern zone, a semi-arid central plateau that dominates the western portion of the country and a low-lying fertile coastal zone that abuts the Mediterranean in the east of the country. A further geographic region of Tunisia is its arid southern zone that extends into the Northern Sahara and comprises the bulk of the country's area.


Deleted: Tunisia has a population of approximately ~11.8 million people<sup>2</sup> and has been governed as a unitary presidential republic following a constitutional referendum in 2022

Deleted: These governorates are further divided into 264 delegations comprised of multiple municipalities. The southwestern governorates are far larger than those in the north and east and have far lower population densities even though they constitute the bulk of the country. For example, these three governorates make up almost 40% of the country by area, but only comprise ~3.5% of the total population<sup>3</sup>. This is primarily as a result of climatic factors, limited economic development and a more recent trend of outward migration.

Deleted: Tunisia's population of approximately million people is unequally distributed across the country as a result of both climactic and geographic factors. Over 80% of the population resides in the eastern and northern coastal zone alone. Conversely

Deleted: The population is also highly urbanized and over 70% of population currently reside in cities or other urban centres<sup>4</sup>. For example, over 70% of Tozeur's population lives in urban areas, despite the governate having both the lowest absolute population (107,912) and  $3^{rd}$  lowest population density (~23/km<sup>2</sup>) of all Tunisia's governorates. This trend in Tozeur is largely as a result of limited water availability and helps demonstrate the critical importance of reliable access to water in the region.

Deleted: The country can be described as falling into the lower-middle income band, with a per capita GDP of ~\$3800 and an HDI of 0.731, ranking it 97 out of 191 countries<sup>5</sup>. It has a Gini coefficient of 33, indicating relatively low levels of inequality. The country had a GDP of \$46 billion in 2021 and has recorded limited economic growth since 2011, with an averag(...[1])



Gender disparities are another development concern in the country. It has a gender gap index score of 0.64 points and ranks 120 out of 146 countries worldwide<sup>13</sup>. While the country scores well compared to other North African nations and has made significant gains to close the gender gap in certain areas, such as health and education, gender inequalities remain widespread in other areas, including political representation and representation in the job market, i.e., economic opportunities<sup>14</sup>.

### Institutional landscape

As previously described, Tunisia is a unitary presidential republic following a constitutional referendum in 2022. This means the country's administrative systems are highly centralised. Governorates, which represent sub-national administrative zones are managed by governors who are appointed by the central authority, while municipal councillors and mayors are directly elected by local populations. This two-tiered structure concentrates power in the hands of the central authority and its appointed representatives, while devolving day-to-day administrative activities to locally elected representatives.

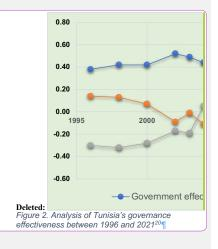
In the context of climate change, the government of Tunisia has been progressive in its approach to relevant issues, particularly when compared with its neighbouring countries. The 2014 constitution enshrines several environmental principles and enables increased citizen participation in decisionmaking processes for relevant social, economic and environmental issues. The country is a signatory to several frameworks on climate change and includes climate change considerations in many of its strategic policy documents. The National Coordination Unit on Climate Change (UGPO) within the Ministry of Environment is the government entity with the mandate to coordinate climate change and adaptation. However, several other ministries and specialized agencies are in charge of climatesensitive sectors and adaptation measures within these sectors, in particular, the Ministry of Agriculture — which is also in charge of water resources — the Ministry of Tourism, the Ministry of Health, as well as the Agency for Coastal Protection and Planning. To-date, adaptation planning and action in Tunisia has been primarily accomplished through a sectoral approach. Until recently one of the min challenges for addressing climate change was the absence of a cross-sectoral steering and coordinating body of climate policy and planning<sup>16</sup>.

Regarding the effectiveness of Tunisia's overall institutional arrangements, the World Bank Group's worldwide governance indicators<sup>16</sup> suggest that the country's governance performance is moderately effective overall, with its best performance occurring in the rule of law indicator. The most recent data for Tunisia show that in 2021, the country's percentile rank<sup>17</sup> for government effectiveness was 45.67; for regulatory guality it was 38.46; and for rule of law the percentile ranking

<u>for Tunisia was 54,81. Figure 2</u> shows a time-series trend for the abovementioned indicators between 1996 and 2021, highlighting the consistent improvement in Tunisia's performance for the rule of law indicator. Conversely, the effectiveness of Tunisia's government and regulatory quality have both declined steadily since 1996, with both indicators well below the 50<sup>th</sup> percentile globally. The scenario described above highlights the country's needs with regard to improved governance and technical capacity development to ensure more effective governance across sectors.







Page 3 of 54

### Adaptation capacity gaps

Tunisia's Updated Nationally Determined Contribution (NDC) estimates that the country needs a total of USD 700 million for capacity development to implement the mitigation and adaptation components of the NDC<sup>19</sup>. Regarding the public sector gaps in capacity for climate change adaptation, the National Capacity Building Plan for Tunisia (2017) identified 13 priority areas for technical and governance capacity development. Similarly, in 2019, Tunisia's first NDC highlighted 10 thematic areas for capacity development as part of a roadmap to achieve the National Plan's objectives. The table below compares these areas.

Table 1. Summary of adaptation capacity gaps for Tunisia<sup>20</sup>

National Capacity Development Plan (2017)	NDC roadmap (2019)	International investment for the implementation of Tunisia's NDC <sup>21</sup>
Basic climate change concepts     Strengthening the strategic and     legislative framework	<u>Monitoring and reporting</u> <u>Education, awareness of the</u> effects of climate change, and	Identification of climate action in <u>Tunisia for political engagement</u> and the urgency of action
Institutional governance     Integration of adaptation into     decision-making processes	<u>good adaptation practices</u> <u>Integration of climate change</u> into development planning	Sectorial orientation identified     and planned     Urgency to implement effective
Economic analysis of climate <u>change and adaptation</u> Financing modalities of climate	<ul> <li>Management of genetic resources (collection, conservation, valuation)</li> </ul>	and sustainable policies to reduce vulnerability and adapt to climate change
<u>change adaptation</u> <u>Development of climate services</u> <u>and products</u>	Negotiations on climate <u>change</u> Drafting of climate financing	<ul> <li><u>Transformational vision</u></li> <li><u>strengthening Tunisia's resilience</u></li> <li><u>to climate change</u></li> </ul>
Organization and support for research on adaptation     Tools for observing and monitoring the effects of climate change and	requests <ul> <li>Rehabilitation of local know-</li> <li>how and spin-offs</li> <li>Monitoring and sustainability</li> </ul>	<ul> <li>Vision for climate finance</li> </ul>
MRV - Information and knowledge management	<ul> <li>Monitoring and sustainability</li> <li><u>of works</u></li> <li><u>Conflict management and</u></li> <li>mediation</li> </ul>	
Education and continuing education     Tools and technologies for     adaptation	<ul> <li>Strengthening the human and material resources of the various key institutions</li> </ul>	

### Climate baseline, in Tunisia and Tozeur

Tunisia is classified as an arid country with hot dry summers and wetter, cooler winters. Data from the World Bank Group's Climate Change Knowledge Portal indicates it has a mean annual temperature of 19.4°C with summer and winter mean temperatures of 28°C and 10°C respectively<sup>22</sup>. On the whole the country receives an average of 263mm of rainfall annually, with the bulk of this occurring in the wetter winter months<sup>23</sup> (September – April).

Although Tunisia is classified as an arid country, its climate demonstrates as much regional diversity as its geography. The proximity of the country to the Mediterranean Sea, combined with its specific topography results in five distinct climate zones (Table 2) that roughly overlay its geographic regions.

### Table 2. Overview of Tunisia's climatic zones

Climate zone	Description
Northern	Characterized by a Mediterranean climate with warm summers of up to 22°C and cool wet
mountainous region	winters. Annual average precipitation often exceeds 700mm.
Central plateau	Dominates the west of the country and is predominately arid with mean annual temperatures
	of 18°C. Average annual precipitation in this area often exceeds 200mm.
Eastern low-lying	An arid steppe climate with mean temperatures exceeding 18°C but significantly more rainfall
coastal zone	when compared with the rest of the country. Average precipitation is variable in this region but
	generally greater than 200mm and less than 400mm per annum.
Cold arid desert	Low levels of rainfall and temperatures seldom exceed 18°C. Average annual rainfall here is
	less than 100mm, much like the rest of the south.

Page 4 of 54

#### Deleted: /background

Climate zone	Description	
Hot arid desert	Covers much of the southern extent of Tunisia. This area extends into the northern Sahara,	
	receives less than 100 mm of precipitation annual and experiences the highest temperatures in the country with temperatures routinely exceeding 35°C in the summer months.	

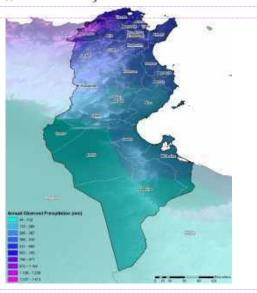
### Climate trends

**Tunisia** experiences significant inter-annual variability. Despite this, there are several clear trends in precipitation and temperature; the data indicates that the first half of the 20<sup>th</sup> century was relatively stable in terms of climate, with more significant changes having occurred over the last 30 years<sup>24</sup>.

#### Precipitation

Tunisia receives mean annual precipitation of 263.5mm, with significant inter-annual variability<sup>25</sup> (<u>Figure 3</u>). There are also great regional differences in annual precipitation and the southwestern areas of the country are exceptionally dry. In these regions average rainfall seldom exceeds 100mm annually<sup>26,27</sup>.

Observed changes to Tunisia's precipitation patterns have been few and include a more recent decreasing trend over the last 30 years. During this period annual precipitation has declined by 3% across the country. This trend has been accompanied by an increase in dry spells and reduction in water availability, particularly in the southern regions.



### Temperature

Observed changes to Tunisia's mean temperatures were relatively minor in the first half of the 20<sup>th</sup> century. However, significant increases have been observed in the last 30 years, with the temperature increasing at a rate of approximately 0.4°C per decade. Overall mean annual temperatures have increased by 1.4°C since 1901 for the country as a whole, with some regions experiencing far greater increases. For example, the northern areas of Tunisia have experienced increases of approximately 2°C with more notable increases in the summer months<sup>28</sup>.

Observed subnational trends

#### Deleted: ¶

Tozeur falls into the southern climate zone within Tunisia. It has a mean annual temperature of 22°C with cool winters and hot summers, where temperatures routinely exceed 35°C. The wind speed fluctuates throughout the year, with average lows of 7.2 km/h in the winter and highs of 18.2 km/h in mid-summer. Despite receiving higher than average rainfall for the Saharan region, mean precipitation is limited to 96mm annually. The bulk of this rainfall occurs during the cooler winter months, however, even the wettest months are dry, and precipitation seldom exceeds 15mm per month<sup>21</sup>.¶ <object>

**Deleted: <object>**Historical climate data for Tunisia is available from 1901 and demonstrates that the region

Deleted: variability

Deleted: A further notable trend has been an increase in flash floods brought about by increased prevalence of intense precipitation in the northern region<sup>22</sup>.

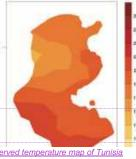
#### Deleted: <code code</pre>

Deleted: As with the Tunisia's precipitation patterns, temperature demonstrates great regional variability. There is an increasing temperature gradient from the north to south, with the lowest temperatures recorded in the Northeast, as a result of both the greater mean elevation and proximity to the Mediterranean Sea (). ¶

Page 5 of 54

Downscaled climate analyses have been undertaken for the region of Tozeur, covering the period 1990 - 2021. These observations indicate a notable increase in mean maximum temperatures

(~1°C). This is an increasing and sustained trend for all the delegations of Tozeur. Precipitation has also been observed to be constantly decreasing, but decreases are more pronounced in some delegations. This is the case for Tameghza and Dguech, for example, which have observed average decreases of ~7mm and ~5mm respectively. Drought has increased significantly in recent years and has been more pronounced during the years when rainfall disturbances were strongest (between 2000-2010). Cold and hot spells have both demonstrated a notable trend, with cold spells decreasing and hot spells increasing currently<sup>29</sup>.



### National climate projections

At a national level, projections for precipitation indicate a decreasing Figure 4. Observed temperature map of Tunisia trend overall of between 4.1% and 6.7% by 2050, with some interregional variability predicted<sup>30</sup>. Minor increases are projected in the north and east of the country and minor decreases projected in the south. The overall decreases, when paired with the inherent interannual variability of the region



means that the likelihood and duration of droughts are expected to increase which will exacerbate existing water stress.

### Projected subnational trends in Tozeur

The Governate of Tozeur, much like the rest of Southern Tunisia, is likely to be subject to the changes described above, which include decreasing and irregular precipitation, increasing temperature and an increase in the likelihood, intensity and duration of heat waves and droughts. These projections are likely to contribute to increased water stress across the governate. Downscaled projections for the for the area support this trend and indicate a decrease in annual precipitation by 14 to 22 mm respectively by 2050 compared to the period 1980-2010, which represents a ~20% reduction overall. Additionally, the most significant increases in mean annual temperature are expected in the south of the territory, where the Delegation of Tozeur and its oasis ecosystems are located, with a maximum increase that could reach +2°C in 2050 under a high emissions scenario<sup>31</sup>. A further localized projection is the formation of

### Climate impacts and vulnerability

Tunisia has a high baseline vulnerability as a result of numerous development, geographic and climate factors. It is a lower-middle income country that is contending with numerous development challenges. The region is also subject to a range of natural disasters, including flooding, sandstorms, and earthquakes. Its southern areas are extremely arid and extend into the northern Sahara, meaning there is low annual rainfall. The region also experiences high interannual variability in its precipitation patterns, resulting in frequent drought periods. These trends are particularly pronounced in the south and southwestern governorates, where temperatures could increase as much as 5.3°C by 2050<sup>32</sup> in Tozeur Governorate, resulting in a climate vulnerability hotspot.

Under current climate change conditions there are numerous impacts which are likely to severely impact the country. These include decreased precipitation, increased temperatures, sea-level rise (SLR) and an attendant increase in the impact of storm surges. SLR and storm surges will have major impacts in the economically critical coastal Sahel zone by affecting tourism and accelerating salinization, which will impact agricultural productivity in the region. In the northern areas rainfall is projected to increase, resulting in increased erosion and a higher likelihood of flash flooding<sup>33</sup>.

Increased temperatures across the country and an associated increase in the number of hot days will result in significant impacts for human and animal health, agriculture water resources and

Page 6 of 54

Deleted: Additionally for the observed time series, the climatic water balance is strongly negative in all the Delegations of the Governorate of Tozeur, which can be attributed to high temperatures for most of the year combined with low precipitation and exacerbated by low soil cover rates, even in the modern oases23

Deleted: Climate projections for Tunisia, like elsewhere, come with some degree of uncertainty. While the accuracy of the climate models may be variable certain trends, including increased variability and an increase in the likelihood, intensity and duration of extreme events is broadly acknowledged across all scenarios.

Deleted: Under climate change conditions, temperatures are projected to increase across North Africa for all models<sup>24</sup>. This includes likely increases of mean and maximum temperatures of 1,3°C by 2040, 2,3°C by 2060, 3,3°C by 2080 and 4,6°C by 2100<sup>25</sup>. These shifts are likely to coincide with an increase in the likelihood, intensity, and duration of heatwaves, with an additional 78 extremely hot days per year projected by 2080. Cold spells and cold nights are also projected to decline. A further localized projection is the formation of a hotspot on the southwestern border of Tunisia and Algeria, where temperatures could increase as much as 5.3°C by 2050<sup>26</sup>.

#### Deleted: in

Deleted: a hotspot in Tozeur on the southwestern border of Tunisia and Algeria. where temperatures could increase as much as 5.3°C by 205027

ecosystems<sup>34</sup>. Additionally, the overall water balance for the country is expected to decrease due to longer periods between water recharge for shallow aquifers and will result in greater reliance on nonrenewable deep (fossil water) aquifers, particularly in the south of the country.

In the southern areas, already common droughts are projected to become more frequent, reducing soil humidity, accelerating desertification, negatively impacting agricultural productivity and placing further pressure on limited groundwater resources<sup>35</sup>. Oases are likely to be acutely affected by these impacts, as identified in Tunisia's 3rd National Communication acknowledged by UNFCCC in 2

arly traditional ones have been included as a strategic priority in Tunisia's RCC as a result of their extreme vulnerability. These ecosystems are of particular concern given their socio-economic importance in otherwise arid and marginal areas. The combination of all of these climate impacts is likely to lead to a range of consequential socioeconomic impacts, including reduced food security and economic development, fewer livelihood opportunities and an increase in conflict over already scarce resources. For Tunisia, the following projected temperature and rainfall trends are expected by mid-century:

A reduction in annual precipitation of between -14 and -22 mm by 2050 compared with the 1980-2010 period.

The greatest increases in mean annual temperature are expected in the south of the region, where the Governorate of Tozeur and its oasis ecosystems are located, with a maximum of up to +2°C in 2050 under Representative Concentration Pathway (RCP) 8.5.

These climate changes are leading to worsening drought and accelerating desertification threatening the integrity of the region's ecosystems, particularly the cases, and undermining the water, food, and economic security of local populations. The risk to water resources available for agriculture is increasing, and modelling indicates a potential drop of between 20% and 33% in conventional water resources in southern Tunisia by 2050<sup>56</sup>.

### **Oasis ecosystems**

Oases are unique natural landscapes found in the arid regions of Tunisia and are of particular importance in the southern Saharan region<sup>37</sup>. One of the defining features of oases is the presence of water, which is crucial for sustaining these unique ecosystems and renders them sen

changes in water availability and quantity. This water is typically derived from underground sources, such as natural springs or groundwater reservoirs. In addition to their contribution to food security and income generation, oases play an important socio-cultural role in Tunisia<sup>33</sup>, where activities in and around these systems have sustained a traditional way of life for centuries. Similarly, in Morocco , where activities in traditional oasis agroecosystems have emerged as critical centres for agrodiversity conservation and the preservation of traditional knowledge

Tunisian oases support a diverse range of plant and animal species, including date palms (Phoenix dactylifera), which are an iconic and economically important crop in the region. Other common, species found in oases include olive trees, fig trees, pomegranates, citrus trees, and various shrubs and grasses. The oases also provide habitats for a variety of wildlife, including birds, reptiles, small mammals, and insects, Tunisian oases are categorised either as traditional (natural) or modern (anthropogenic), but the biophysical characteristics of both are near enough as to be identical. Traditional oases represent unique forms of adaptation to extreme environmental conditions, <u>...</u> particular the case of olive trees in Degache delegation of Tozeur present traits of adaptation and resilience to the Harsh environmental conditions that could be useful for breeding varieties more <sup>40</sup>. These cases developed through the centuries by local farmers to support their resilient to drought ivelihood, combining different crops (date palms, fruit trees, vegetables, and fodder) with livestoc preeding<sup>41</sup>.

There are a total of 267 oases in Tunisia, 126 of which are traditional (53%) and 141 are modern (47%)<sup>42-43</sup>, which are either fed by underground rivers originating in the Atlas Mountains (natural), or via groundwater extracted<sup>44</sup> from deep non-renewable aguifers (modern). Junisian oases provide valuable ecosystems goods and services that generate heritage, agricultural, tourism, cultural,

Deleted: SLR and storm surges will have major impacts in the economically critical coastal Sahel zone by affecting tourism and accelerating salinization, which will impact agricultural productivity in the region. In the northern areas rainfall is projected to increase. resulting in increased erosion and a higher likelihood of flash flooding28. Deleted: is

Deleted: Updated

Deleted: to the Deleted: . Oases

Deleted: NBSAP

Deleted: Another interesting characteristic of oases is their generation of a localised microclimate, known as the oasis effect through the evaporation and evapotranspiration of water. This makes oases highly sought after ecosystems and enables a range of organisms to survive in areas that would otherwise be uninhabitable

Deleted: plant

Deleted: In Tunisia

Deleted: can

### Deleted: be

Deleted: developed through the centuries by local farmers to support their livelihood, combining different crops (date palms, fruit trees, vegetables, and fodder) with livestock breeding<sup>29</sup>. Tozeur has both types of oases

Deleted: Human populations across Tozeur are reliant on the water resources afforded by oases, and local populations are intrinsically connected to these unique ecosystems through long-standing economic dependencies and deeply embedded cultural ties. Tunisian oases

Deleted: for

historical, and environmental benefits. The general differentiating features between traditional and modern cases are commonly accepted and confirmed by research and fieldwork<sup>45</sup>. Their main characteristics are summarised in the table below.

Table 3. Summary of the characteristics of traditional and modern oases in Tunisia<sup>46</sup>

Characteristic	Traditional oasis	Modern oasis
Morphology/layout	Fragmented and small farms	Contiguous, larger farms
Palm tree density	High density (> 200 trees/ha)	Medium density (100-150 trees/ha)
Date varietals	Mostly common varieties	Mostly commercial varieties
Land tenure	Sharecropping (khemassat <sup>47</sup> )	Wage-earning and direct farming methods
Intensity	High density and wide species diversity	Extensive and organised, fewer species
Intercropping	Vegetable and forage crops	Monoculture
Irrigation	Surface irrigation network of earthen	Modern irrigation network with concrete or PVC
ingation	canals	pipes, water-saving systems
Historical use	Subsistence-focused	Commercialised

The soil found in traditional oases is generally described as being anthropomorphised because of centuries of cultivation. This human intervention has shaped the structure and productivity of the oases, leveraging the oasis effect and availability to water to enable the establishment of sustainable agricultural systems in the harsh desert environment. In this regard oases can be considered as engineered agro-ecosystems developed by populations around water points. The governate of Tozeur has 29 traditional oases extending over 3,400 ha, which represent approximately 40% of the total area of oasis-dependent farms in the region.

### Threats to oasis ecosystems

In reference to the projected risks for crop production in the Mediterranean Basin<sup>48</sup> in the 5<sup>th</sup> IPCC report, the irrigation requirements for date palms in Tunisia under RCP8.5 could increase by 34% in 2050 from present to sustain date production with adverse effects on groundwater resources. In addition, the combination of high temperatures and high relative humidity can be dangerous for livestock and has already decreased dairy production in Tunisia<sup>49</sup>.

Similarly, Table 4 overleaf shows the historical climate hazard trends and resultant extreme events that have been observed in Tozeur Governorate. This analysis is complemented by a summary of the projected changes for each parameter under the Representative Concentration Pathway (RCP) 4.5 and 8.5 scenarios until mid-century. The parameters have been selected based on their effects on the ecosystem services provided by oases (traditional and modern). Deleted: Degradation of

	Climate hazards	Variables and corresponding indicators	<u>Observed</u> <u>1990 - 2021</u>	Projections RCP 4.5 (2050)	Projections RCP 8.5 (2050)
		Minimum, average, and maximum annual temperatures	<u>Min. 14.92</u> Avg. 21.3 <u>Max.27.8</u>	<u>Min. 15.9</u> Avg. 22.3 <u>Max. 28.78</u>	<u>Min. 16.14</u> <u>Avg. 22.5</u> <u>Max. 29</u>
TREND		Potential evapotranspiration	<u>-1305</u>	<u>-1327</u>	<u>-1362</u>
	Decreased rainfall	Cumulative annual precipitation	<u>108</u>	<u>102</u>	<u>99</u>
	Meteorological drought	WSDI heat wave index	<u>24.5</u>	<u>46</u>	<u>49</u>
اب ا		Index of consecutive dry days CDD	<u>89</u>	<u>93</u>	<u>97</u>
E EVENTS		Index of consecutive rainy days CWD	<u>2.9</u>	<u>2.6</u>	<u>2.5</u>
EXTREME	Agricultural drought and water	Water balance from October to May	<u>-1206</u>	<u>-1230</u>	<u>-1250</u>
ш	Intense rainfall	Number of days with heavy to extreme rainfall	<u>0.6</u>	<u>0.8</u>	1
	Heatwaves	Number of days of extreme heat between June and August	<u>65-75</u>	<u>87-94</u>	<u>94-100</u>

Table 4. Overview of observed and projected trends in selected climate hazards for the Tozeur Governorate

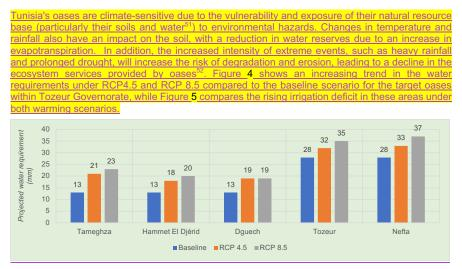


Figure 4. Baseline and projected additional water requirements (mm) for the oases in each delegation by 2050 and RCP scenario<sup>53</sup>

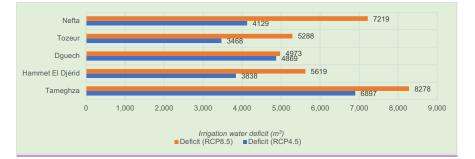


Figure 5. Projected increases in the irrigation water deficit (m<sup>3</sup>/ha) for the oases in each delegation by 2050 and RCP scenario<sup>54</sup>

Global rates of the degradation of agrobiodiversity.<sup>55,56</sup> are as high as 75%, according to the Food and Agriculture Organization (FAO) of the United Nations<sup>57</sup>. The degradation of rangelands (including basis ecosystems) in the central and southern interior regions of Tunisia is mainly the result of decreasing and more-variable rainfail, coupled with the eradication of natural vegetation and subsequent erosion<sup>58</sup>. Furthermore, the high risk of genetic erosion and disappearance is an additional impact on agrobiodiversity that is driven by centuries of agricultural selection and development by farmers<sup>59</sup>. Recent research into the factors that leopardise ecosystem supply in traditional oases shows that despite their social, economic, and cultural importance, these bases are currently facing multiple socio-environmental threats<sup>69</sup>. Of these, water-related issues — including decreases in agrobiodiversity, primarily due to the spread of monocultures of commercial date varieties. Oasis ecosystems are also threatened by social transformations such as depopulation,

traditional knowledge as well as loss of cultural heritage<sup>81</sup>, that lead to decrease in adaptive capacity

**Deleted:** are as high as 75%, according to the Food and Agriculture Organization (FAO) of the United Nations<sup>30</sup>. The degradation of rangelands (including oasis ecosystems) in the central and southern interior regions of Tunisia is mainly the result of decreasing and morevariable rainfall, coupled with the eradication of natural vegetation and subsequent erosion<sup>31</sup>. Additional factors that drive ecological degradation in these ecosystems include but are not limited to overgrazing and the detrimental use of machinery<sup>32</sup>. Furthermore, the high risk of genetic erosion and disappearance is an additional impact on agrobiodiversity that is driven by centuries of agricultural selection and development by farmers<sup>33</sup>. Recent research into the factors that jeopardise ecosystem supply in traditional oases shows that despite their social, economic, and cultural importance, these oases are currently facing multiple socio-environmental threats<sup>34</sup>. Of these, waterrelated issues — including desertification, drought, salinization, or overexploitation — represent the main threat, followed by decreases in agrobiodiversity, primarily due to the spread of monocultures of commercial date varieties. Deleted: and by

Deleted: and Deleted: loss<sup>35</sup>.

<u>of communities as loss of traditional water systems based on groundwater, such as *foggar* in Tunisia.<sup>62</sup></u>

### Tozeur Governorate

The Governorate of Tozeur is the county's westernmost governate with an area of ~5,600km<sup>2</sup> and a population of ~108,000, which represents approximately 1% of the total population. It is divided into five delegations, namely: Tozeur; Nefta; Tameghza; Dguech (or Degache)<sup>63</sup> and Hazoua (Figure 6). The governate falls into the Northern Saharan region and can be described as having hot desert climate<sup>64</sup>. It generally receives less than 100mm of rainfall per annum, resulting in an area that is extremely arid and has a high dependence on the extraction of underground water resources to meet its water requirements. Over 70% of Tozeur's population lives in urban areas, despite the governate having both the lowest absolute population (107,912) and 3<sup>rd</sup> lowest population density (~23/km<sup>2</sup>) of

all Tunisia's governorates. This trend in Tozeur is largely as a result of limited water availability and helps demonstrate the critical importance of reliable access to water in the region.

Geographically the governate is low lying, relatively flat and almost completely below 100m above mean sea-level (amst). Forty-five nerven of its area is comprised by two large dry saline lakebeds that form a portion of the low-lying *Chott el Djerid* — the country's largest body of saline water. The dominance of these geographic features on the landscape influences many aspects of the Governorate including the types of economic activities that are practiced, the relative agricultural potential of different areas and notably the population distribution of the governate as a whole.

Regarding bulk infrastructure in the region, improvements have been noted in recent decades in transportation of people, goods, animals, fodder, and conveyance of water<sup>65</sup>. However, rural transportation infrastructure was seen to have declined during this time period, predominantly as a result of poor maintenance following flood events<sup>66</sup>.

As a result of Tozeur's inherent aridity the area has a low population density with uneven distribution, much like the Tunisia's other southern regions. Major economic activities in the region are linked to the availability of water, and most inhabitants reside in major towns or aggregate around its oasis ecosystems, which are critical resources for its population. Its economy is centred on agriculture and tourism, with the cultivation and production of dates supporting livelihoods throughout the governorate. In 2016 alone, the 29 oases five delegations within Tozeur's produced almost 20 000 tons of dates (Figure 7). More than half of these (54%) were produced in the delegation of Tozeur (being the largest), with the remaining 46% produced in Déguech and El Hamma el Jerid (15% each), Tamaghza (10%), and Nefta (6%).

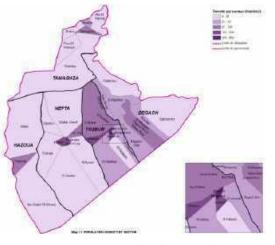


Figure 6. Population density of the Governorate of Tozeur

Deleted: An emergent risk being driven by the degradation of oasis ecosystems is the development and spread of wildfires. A growing trend where agricultural and irrigation activities have been abandoned in Tunisian oases is an increase in soil salinity leading to leaching. This scenario creates an enabling environment for the spread of alien invasive plant species (driven by changes in salinity and hydromorphology) which rapidly colonize up to 100% of the soil surface<sup>36</sup>. During the summer, under the effect of high temperatures, this halophilic flora dries out and becomes highly combustible, exposing the oasis ecosystem to the risk of fire. These fires are a frequent phenomenon, the most recent having been observed in July 2022 (Figure 5) in the traditional oasis of Nefta<sup>37</sup>. The primary impacts of wildfires on oasis ecosystems include: i) damage to the palm grove and loss of date production; ii) loss of ecosystem services, including some of the crop's plant genetic resources; iii) loss of mammals, avifauna, reptiles, insects as well as the soil fauna whose ecology is linked to the palm grove; iv) destruction of the spontaneous flora of the oasis microclimate and loss of its ecological role in maintaining the functioning of ecosystems; and v) damage to the economy of the families affected by these fires and deterioration of their standard of living, as well as the risk of their exodus to other places<sup>38</sup>.  $\left[ \dots [2] \right]$ 

Deleted: 5
Deleted: 100masl. 45%
Deleted: to
Deleted: influence

Page 11 of 54

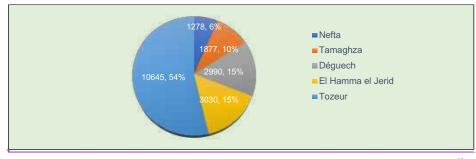
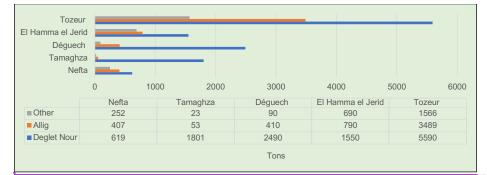


Figure 7. Annual date production (tons) and % contribution to total production in the five delegations of Tozeur Governorate<sup>67</sup>

Southern Tunisia is an area known for its production of the economically important Deglet nour date varietal, which accounted for ~82% of date palm cultivars in Nefzaoua region in 2015<sup>68</sup>. The delegations within Tozeur Governorate show a similar dominance of this varietal as shown by Figure 8 where the proportion of Deglet Nour relative to other date varietals ranged between 48% and 96% in 2016.



#### Figure 8 Unemployment

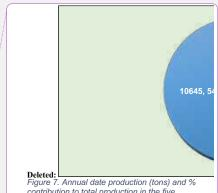
The unemployment rate has increased from 15.4% (2014) to 24.8% in 2019, with the rate for higher education graduates very high (over 26%). Until the end of 2015, the labour market in Tunisia suffered from a structural imbalance that lasted under the effect of the slowdown in economic activity. In all delegations of the Governorate of Tozeur, the unemployment rate is still higher for women than for men. The disparities are even more pronounced for higher education graduates, where the rate of unemployed women graduates is almost double that of men in all the intervention areas.

Average annual production (tons) of Deglet nour, Allig, and other date varietals in the five delegations

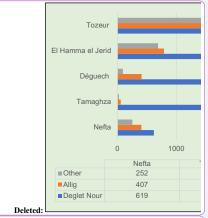
#### Migration

The Governorate of Tozeur has a migration deficit that reveals the socio-economic changes and the <u>lifficulties of integrating young people into the labour market. The region of Tozeur and the South</u> West in general is a sparsely populated region that is gradually losing its active elements <u>Jnemployment and underemployment are the two main factors fuelling migratory flows and explain</u> the slowdown in the region's demographic growth. Two delegations out of five have recorded a negative migratory balance, namely Tozeur (-562) and Tameghza (-34). The importance

Page 12 of 54







Deleted: Annual production (tons) of Deglet nour, Allig, and other date varietals in the five delegations480

Deleted: <u>Migration</u> The Governorate of Tozeur has a migration deficit that reveals the socio-economic changes and the difficulties of integrating young people into the labour market. The region of Tozeur and the South-West in general is a sparsely populated region that is gradually losing its active elements. Unemployment and underemployment are the two main factors fuelling migratory flows and explain the slowdown in the region's demographic growth. Two delegations out of five have recorded a negative migratory balance, namely Tozeur (-562) and Tameghza (-34). The importance of migratory income and the development of informal oases are replacing the traditional source of agricultural [... [3]

migratory income and the development of informal oases are replacing the traditional source of agricultural income and constitute the main source of income in the region.

### Gender, socioeconomic, and social inclusion in Tunisia, Tozeur

Climate change impacts in Tunisia are not gender-neutral. Specific inequalities in men and women's access to the assets, opportunities, and decision-making power that would enable them to successfully adapt to new climate conditions and the differential social roles of men and women in Tunisia, particularly in rural areas, result in differential vulnerabilities and adaptive capacity<sup>70</sup>. In addition, in Tozeur, the indigenous Amazigh community grapples with different challenges, of geographical presence due to their urban migration due to the harsh environmental conditions in the region, eroding their cultural practice and crafts<sup>71</sup>. The drivers of gender-based vulnerability to climate change in Tunisia can be separated into three general areas of inequality: i) access to resources; ii) opportunities for improving existing livelihoods and developing alternative livelihoods; and iii) participation in decision making<sup>72</sup>.

Women's access to land in Tunisia is limited despite being guaranteed by law. Indeed, land is not seen as an asset that can be bought or sold, but is managed according to family and kinship structures, marriage and religious customs and inheritance laws. As a rule, men control land and women only have access to it through their male relatives. This prevents them from using the land more profitably and jeopardizes the growth of rural women's income. Without land and tenure security, a woman can neither access credit nor belong to agricultural associations, especially those dealing with the processing and marketing of products. This obstacle prevents them from accessing funding and enjoying their rights. In some cases, however, women have gained better access to land<sup>73</sup>.

In the Tozeur region, as heads of household increasingly abandon certain oases for lack of profitability or limited financial means, women's contribution to the composition of family income has expanded into new (previously unexplored) areas, including paid work outside the oasis<sup>74</sup>. This type of employment is becoming of major importance, firstly to show their presence in the household but also to contribute to household resources. In addition to the traditional responsibilities of housework and child-rearing, in many household's oasis women must oversee the household budget and manage and certain decision-making. Lifestyles, customs, behaviour, and even economic activities vary greatly. In the urban areas of Tozeur and Nafta, for example, a certain discrimination between agriculture and domestic life is very clear. Women in these areas generally do not work in the fields, as the tasks are considered difficult. In the mountainous areas of Tameghza, where the way of life is semi-rural, women are involved in the work in the lower fields of the oasis (irrigation, hoeing, weeding, harvesting, packaging, conservation of local seeds, processing for family consumption, henna crops, summer crops such as fodder and medicinal plants). Women are also sometimes responsible for the management of the herds, employed as family helpers or as workers in the date packaging workshops; and in the informal and precarious sector, which is characterised by difficult working conditions and the virtual absence of social rights, where, moreover, compliance with sanitary and phytosanitary measures is not systematic<sup>75</sup>. Their remuneration varies from 15 to 20 dinars (USD 6.38 USD per day, 2022 rate). In terms of health, women suffer from chronic illnesses, sometimes directly linked to climatic conditions and unsuitable working conditions. This situation very often pushes women into poverty and social exclusion, accentuating their vulnerabilities because they have no resources or alternative solutions to remedy them. Table 5 below summarises the gendered nature of climate change risks and impacts within the Governorate of Tozeur.

Table 5<sub>\*</sub>Overview of gender issues relative to climate change risks and impacts in the Governorate of Tozeur<sup>76</sup>

Theme	Climate change impacts	Gender issues and risks		of Tozeur <sup>49</sup>
Living	Agriculture and food insecurity: The	Issue: Increased pressure on women's capacities to	the second s	
conditions	irregularity of the rains strongly disrupts the	produce crops, to fulfil their responsibility for food and		Deleted: Risks and impacts related to
	cropping calendar which has consequences	the health of children within the household.		
	on agricultural production (fall in production,	Risks: Deterioration of the economic and health		

**Deleted:** Overview of gender issues relative to climate change risks and impacts in the Governorate of Tozeur<sup>49</sup>¶

Page 13 of 54

Theme	Climate change impacts	Gender issues and risks	Deleted: Risks and impacts related to
	or even production reduced to nothing).	situation through an increase in malnutrition and	
		economic and social inequalities between the sexes.	
	Health: Increase in epidemic and endemic	Issue: Women are considered responsible, within the	
	risks due to the deterioration of	household, for health care to be provided to the various	
	environmental conditions (water quality due	members of the family and in particular to children and	
	to the drying up of springs, floods, etc.).	the elderly, the negative impact on the health status of	
	For example, women in Tozeur report that	the population has consequences on women's	
	the length of the dry spell leads to persistent	workload and their own health status.	
	coughs.	Risks: Deterioration in the state of health of the	
		population, especially children (malnutrition, diarrhoea)	
		and increase in health expenditure.	
	Diversification of economic activities: The	Issue: The diversification of activities in addition to	Deleted: ¶
	irregularity of harvests due to the vagaries	agriculture and livestock (handicrafts, trade, mica mines)	Accentuation of seasonal and long-lasting
	of the weather forces us to diversify	can certainly be considered as an adaptation strategy,	migratory phenomena: Migration to nearby
	activities to secure resources.	but it also constitutes an additional workload carried out	municipalities or even to more distant regions to
		to the detriment of other tasks and/or well-being.	temporary work. Men would move to big cities.
		Risks: This increase in the workload of women results in	temporary work. Wen would move to big cities.
		a reduction in the time available for the care of children	
		with the risk of deterioration of their state of health	
		(particularly nutritional). They are also exposed to	
		various forms of violence, including exploitation.	
Water	Water and sanitation: Climate change	Issue: Increased pressure on the resource leads to an	
supply	affects the availability and quality of water,	increase in the workload of women and girls, who are	
Supply	ancels the availability and quality of water,	often responsible for collecting water in households.	
		This can reduce their time available for productive and	
		educational activities, as well as their health and well-	
		being.	
		Risks: women's workload increases and their time	
		available for education and other productive activities is	
		reduced.	
Access to	Land insecurity: Droughts and episodes of	Issue: More difficult access to land for women and	
Access <u>to</u> and	torrential rain contribute to soil degradation	young people. The plots available to women are often	
control of	(erosion, landslides) and indirectly	of poorer quality (quality of land, access to water) and	
natural	increase land pressure.	more vulnerable to climate change. Due to land	
	increase land pressure.	insecurity (women not inheriting land), women do not	
resources			
		invest in the plots they use and do not practice adaptation techniques such as soil conservation that	
		would reduce climate risks.	
		Risks: Increase in inequalities and precariousness;	
	Description of a structure surgery	Pressure on resources aggravating climate change.	
	Degradation of natural resources:	Issue: Increase in the arduous nature of the work and	
	Deterioration and more difficult access to	the time required for collection and picking, mostly	
	certain resources including water, fruits,	carried out by women.	
	etc.).	Risks: Loss of income, sources of food diversification,	
		means of subsistence.	

### Project area

The economic, social, environmental, and cultural importance of traditional oasis ecosystems is well established. Based on the climate trends described above, as well as the socioeconomic factors of the southwestern parts of Tunisia and Tozeur's emergence as a climate vulnerability hotspot where temperatures could increase as much as 5.3°C by 2050<sup>77</sup>, the governorate of Tozeur was selected as the target project site. Five of the governorate's six delegations are home to traditional oases. For the purpose of this project, only the five delegations where the traditional oases exist are mentioned, namely: Dequeche. Hamet Jerid, Nefta, Tamaghza and Tozeur. These oases are particularly vulnerable to the impacts of climate change according to a study led by the Ministry of Environment between 2022 and 2023<sup>77</sup>. The proposed project will be implemented in 29 traditional oases within the delegations of the construction of the construction of the sector of the construction of the sector of the sector of the proposed project will be implemented in 29 traditional oases to *Topology*.

between 2022 and 2023<sup>30</sup> The proposed project will be implemented in 29 traditional oases within five delegations of the Governate of Tozeur (Figure 9). These 29 traditional oases are home to ~7500 farms, i.e., about 40% of the oasis farms of the governorate, producing ~75% of the total amount of dates.

Deleted: the

Deleted: Figure 9 and Figure 10).

Page 14 of 54



Figure 9. Aerial view of the oases of the Governorate of Tozeur79

The proposed project will be implemented in these 29 traditional cases, covering a total area of ~3500 ha. Table 6 below defines the three categories of project beneficiaries, followed by an estimation of beneficiaries for each delegation targeted by the project.

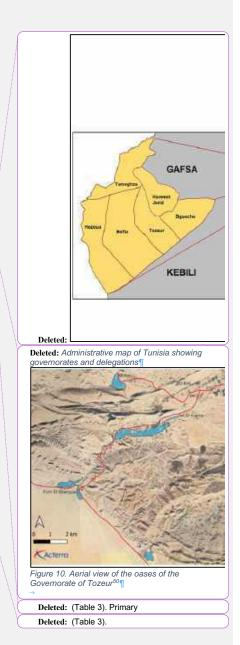
Table 6. Description of project beneficiary categories<sup>80</sup>

Beneficiary category	Description
Participant	An individual who physically takes part in a project activity and directly receives
	equipment, training, or other assets from the project. Project participants are
	automatically considered direct beneficiaries, while not all direct beneficiaries are
	participants. For instance, the members of the household of a project participant
	will be direct beneficiaries.
Direct beneficiary	Individuals or households who will benefit from project activities although not as
	explicitly as project participants. For example, non-participant farmers in the
	project area will benefit from the improvements to irrigation efficiency and the
	spread of good practices promoted by the project.
Indirect beneficiary	Individuals who will benefit from the project but not as participants or as direct
	beneficiaries are considered indirect beneficiaries. For instance, the total
	population of a municipality within which project activities take place can benefit
	indirectly from project activities such as improved agricultural production which
	contributes to the local economy and may increase employment opportunities.

<u>Considering the abovementioned categories, proposed</u> project participants will comprise ~3800 smallholder farmers, i.e., 50% of the total number of farmers in the 29 oases. Direct project beneficiaries consist of all farmers in the project area, approximately 7600 individuals. The project will indirectly confer indirect adaptation benefits on ~110 000 vulnerable people, this being the total population of the five delegations within the Governorate of Tozeur, Table 7 below shows the spread of oases between the five delegations, as well as the average size of oasis per delegation, and the

size of each individual casis. Oases that are less than 10 hectares (ha) in size are indicated in red; those between 10 and 50 ha in orange; between 50 and 150 ha in yellow; between 150 and 300 ha in light green; and those cases larger than 300 ha in extent are shown in dark green as per the legend below. Table 7 also shows the number of participants, direct beneficiaries, and indirect beneficiaries per delegation as per the categorisation in Table 6 above.

Within the five target delegations, there are only three oases that are larger than 300 ha and three that are smaller than 10 ha. For the remaining 23, four are between 150 and 300 ha; 12 between 50 and 150 ha; and seven between 10 and 50 ha (Figure **10** overleaf).



Page 15 of 54

	Legend <u>0-10 h</u>	na <u>10-50 ha</u> ,	<u>50-150 ha</u>	150-300 h	a 300+ ha
<u>Delegation</u>	<u>Oasis</u>	<u>Size (ha)</u>	Participants	<u>Direct</u> beneficiaries	Indirect beneficiaries
	Remada	<u>352</u>			
<u>Nefta</u> 4 oases	<u>Fatnassa</u>	<u>280</u>	<u>905</u>	<u>1810</u>	22 575
215 ha average	Beni Ali	<u>210</u>			22.010
	Ras El Ain	<u>20</u>			
	Ain El Karma	<u>88</u>			
	Tamaqhza	<u>87</u>			
<u>Tameqhza</u> 6 oases	Fom Elkhanga	<u>48</u>	<u>461</u>	<u>921</u>	<u>6 631</u>
47 ha average	Mides	<u>29</u>			
	<u>Chebika</u>	<u>25</u>			
	El Brik	<u>3</u>			
	Sabaa Abar	<u>337</u>			
	Mahassen	<u>145</u>		<u>1306</u> <u>2611</u>	<u>22 809</u>
	Ain Torba	<u>94</u>			
	Ain Rebah	<u>62</u>			
Dquech 10 oases	Bouhlel	<u>60</u>	<u>1306</u>		
86 ha average	El Manechi	<u>55</u>			
	Ouled Hmida	50			
	Zaouiat Al Arab Dghoumes	<u>45</u>			
	Mountain	<u>9</u>			
	Tazarit Mountain	<u>6</u>			
El Hamma el Jerid	<u>El Erg</u>	<u>123</u>			<u>7 104</u>
3 oases	Ennamlet	<u>120</u>	<u>392</u>	<u>783</u>	
114 ha average	Mouhareb	<u>100</u>			
	Ouassat	<u>304</u>			
	Rabbat	<u>291</u>	700	4.475	
<u>Tozeur</u> 6 oases	Abbes	273	<u>738</u>	<u>1475</u>	<u>50 744</u>
<u>o oases</u> 178 ha average	Hafir	<u>84</u>			
	Castilia	<u>74</u>			
	Jhim	<u>43</u>			
<u>29 oases</u> 117 ha average	Grand totals	<u>3 417 ha</u>	<u>3800</u>	<u>7600</u>	<u>109 863</u>
20 12	7				
10	/	4	3		3
0 50-150	10-50	150-300	300-		0-10
50-150	10-50	Oasis size (ha			0-10

				Deleted: proposed
	150-300 h	a 300+ ha	The second second	Deleted: and
				Deleted: Size (
h	Direct enoficiaries	Indirect beneficiaries		Deleted: )
2	enenciaries	Denenciaries		D. I. (. ). In allow of the survefields

-(	Deleted: and
(	Deleted: Size (
Ì	Deleted: )
	Deleted: Indirect beneficiaries
	Deleted: Delegation
	Deleted: <u>Nefta</u> ¶ (4 oases)¶ ¶ ¶
	1 (15)

Figure 10. Summary of oasis extent per delegation

Page 16 of 54

### **Project/Programme Objectives:**

To address the risks and challenges described under the background and context section, the proposed project employs an overarching objective and three specific objectives as described below.

### General Objective

If cross-sectoral climate change adaptation strategies, training and concrete adaptation projects are mainstreamed into the management of traditional cases of the Governorate of Tozeur, then the vulnerability of communities in traditional cases to the effects of climate change will be reduced because of the diversified and enhanced livelihoods opportunities and improved adaptive capacity of communities and institutions of Tozeur.

### Specific objective 1

Strengthen institutional and technical capacity for oasis management in the public sector and civil

### Specific objective 2

Implement concrete adaptation activities that promote the adoption of climate adaptation and livelihood enhancement measures, Component 2).

### Specific objective 3

Improve communication and the evidence base for good practices in climate adaptive management

of traditional oases (Component 3).

### **Project/Programme Components and Financing:**

Table 8 below and overleaf summarises the proposed project's components, outputs, outcomes, and corresponding budget allocation.

Table 8. Overview of project components, expected outputs, outcomes, and budget

				//// Delet
Project	Expected Concrete Outputs	Expected	Amount	Delet
Components		Outcomes	(US\$)	Delet
Component 1:	1.1.1. Five delegation-level plans updated	1.1. Capacity of national and	<mark>,1 475 000</mark>	
Institutional	through stakeholder consultation	sub-national institutions		
capacity <u>building</u>	1.1.2 National-level workshop for all relevant	strengthened through development of plans and		Delet
	institutions and actors to present the climate			//////secto
	change adaptation plans held.	adaptative management of		
		oasis ecosystems		
	1.1.3. Cross-sectoral capacity building activities for national and subnational			
	institutions and stakeholders undertaken.			Delet
				Delet
	1.1.4. Capacity assessment and strengthening of existing CSOs in targeted			Delet
	oases for climate change adaptation			/ /// (1
	management.			Delet
<u>Component 2</u> :	2.1. <u>1. Low-carbon, climate-smart irrigation</u>	2.1. Improved capacity for	<mark>6 170 000</mark>	Delet
<u>Concrete</u>	systems developed.	efficient and climate-smart management of water.		Delet
adaptation projects	2.1.2. Drought-adapted local biodiversity	biodiversity, and agricultural		Delet
	conserved through improved tools and	resources		
				Delet

Deleted: oasis agroecosystems and livelihoods of the most vulnerable communities are diversified and strengthened Deleted: because adaptative Deleted: will be increased in the most vulnerable oases Deleted: the Governorate Deleted: The proposed project's first specific objective is to Deleted: Deleted: The second specific project objective is to Deleted: . Deleted: The final specific project objective is to improve knowledge management Deleted: oasis management. Deleted: Table 4 Deleted: 1.1. Climate adaptation services for oases mainstreamed through co-developing a governance mechanism Deleted: Strengthened governance Deleted: 3 217 500 Deleted: technical capacity for Deleted: Strengthening institutional and technical Deleted: for oasis management eted: . Institutional eted: technical eted: <mark>-adaptive</mark> eted: <mark>of</mark> eted: authorities eted: communities strengthened through crossoral training eted: <mark>CBPP</mark>¶ Action plans to combat oasis ecosystem adation implemented eted: Interventions to improve the efficiency of eted: Enhanced livelihoods eted: 4 244 800 eted: networks eted: oasis communities through more eted: ecosystems eted: Enhanced livelihoods for oasis communit(....[6]) Deleted: systems

Project Components	Expected Concrete Outputs	Expected Outcomes	Amount (US\$)
	practices, 2.1.3. Pilot farms with training programmes on casis agriculture developed.	diversification, market	
	2.2.1. Traditional good practices in oasis agriculture captured and disseminated. 2.2.2. Platform for the marketing of oasis	access, and skills development of oases communities 2.3. Support provided for	
	products developed. 2.3.1. Capacity assessment and strengthening for climate change adaptation	locally implemented interventions at selected oases, prioritizing ideas which can be replicated in	
	of existing CSOs in targeted oases. 2.3.2. Calls for proposals for concrete adaptation interventions developed, advertised, and awarded for implementation	other oases in and beyond the Governorate of Tozeur	
Component <u>3</u> : Data, knowledge and communication	3.1.1. Information platform on new technologies and good practices in climate adaptative oasis management developed	3.1Improved knowledge management and jearning for climate adaptative management of oasis	675 000
management,	3.1.2. Action plan and communication tools developed and implemented.	ecosystems	
	3.1.3. Regular events to share results and		
	evidence for climate adaptative		
	management of oasis ecosystems organize and held.	ed	
	3.1.4. Exchange missions for dissemination of good practice in climate adaptative	]	
	management of oasis ecosystems organize	ed and a second s	
6. Project Exect	and held Ition cost		<mark>.889 000</mark>
7. Total Project			9,209,000
8. Project Cycle	Management Fee charged by the Implement	nting Entity (if	788 000
applicable)	ancing Requested		9,997 000
	anonig Nequesteu		

## **Projected Calendar:**

### Table 9. Milestones and projected calendar for the project

Milestones	Expected Dates	
Start of Project Implementation	January 2026	 Deleted: 2025
Mid-term Review (if planned)	June 2028	 Deleted: 2027
Project Closing	December 2029	 Deleted: January 2030
Terminal Evaluation	September 2030	(Dented) 2000

Page 18 of 54

### **PART II: PROJECT JUSTIFICATION**

A. Describe the project/programme components, particularly focusing on the concrete adaptation activities of the project, and how these activities contribute to climate resilience. For the case of a programme, show how the combination of individual projects will contribute to the overall increase in resilience.

······································
The proposed project comprises three interrelated components: <u>1) institutional capacity</u> building: 2)
concrete adaptation projects ; and 3) data, knowledge and communication management. The project aims to mainstream cross-sectoral climate change adaptation strategies, training, and concrete
adaptation projects into the management of the traditional cases of the Governorate of Tozeur. The
project's ultimate goal is to reduce the vulnerability of communities in traditional oases to the effects
of climate change through diversified and enhanced livelihoods opportunities and improved adaptive
capacity <mark>of communities and institutions</mark> in Tozeur. The project theory of change is included as Annex 1 to this Concept Note.
Concerning site selection, the project will be implemented in the 29 traditional oases <sup>81</sup> in Tozeur Governorate. These sites were selected based on their vulnerability to the impacts of climate change
as described in Part I of this Concept Note.
Component 1: Institutional capacity building
The project's first component will focus on strengthening cross-sectoral technical capacity
and refining the local climate change adaptation plans for the five delegations within
Tozeur Governorate.
The rationale for this component is to build on existing work undertaken by the Ministry of
Environment and others to improve technical capacity for climate adaptive oasis management for institutions at national and subnational levels. Improved technical capacity will assist with
coordination and promote extended collaboration between national and subnational government in
Tunisia, as well as between stakeholders from various sectors, i.e., public, private, civil society, and
non-governmental organizations (GDAs and other NGOs). Similarly, capacity development under
this component will generate co-benefits for stakeholders involved in natural resource management in other areas and sectors, i.e., not just oases, Interventions under this component will also focus on
the adaptation capacity gaps defined in Tunisia's NDC <sup>82</sup> . Component 1 comprises one outcome and
four outputs, as well as several activities which are described below. The activities of Component 1
will be implemented and coordinated centrally, by the National Project Management and Coordination Unit which will be established at the level of the National Climate Change Coordination
Unit, Ministry of Environment.
Outcome 1,1 Capacity of national and sub-national institutions strengthened through development
of plans and training to promote climate adaptative management of oasis ecosystems
This outcome will use project funds to refine and update the five delegation-level climate change
adaptation plans developed during 2022. Similarly, activities under this outcome will identify the
national and subnational stakeholders and actors involved in the management of oases in Tunisia and Tozeur, targeting them with capacity development and the promotion of good practices in climate
adaptive oasis management that can be duplicated in the prioritized oases targeted for concrete
adaptation projects under Component 2.
Output 1.1.1. Five delegation-level plans updated through stakeholder consultation
Project funds will be used under this output to review and update the five climate change casis
management plans that were developed in 2022 for the delogations of Nefter Tamoghza, Davech

management plans that were developed in 2022 for the delegations of Nefta, Tameghza, Dguech, El Hamma el Jerid, and Tozeur<sup>as</sup>, respectively. This output will build on the original plans and refine them as necessary based on the outcomes from stakeholder engagement and other project

Deleted: i) strengthening Deleted: and technical Deleted: for oasis management; ii) adopting climate Deleted: and livelihood enhancement measures; and iii) improving Deleted: management Deleted: the evidence base for oasis Deleted: oasis management, as well as to diversify and strengthen livelihoods and sources of income Deleted: most vulnerable people. Deleted: and increase Deleted: the most vulnerable oases of the Governorate of Deleted: their omission from similar projects in the past as well as Deleted: Strengthening institutional and Deleted: oasis management Deleted: manage the stakeholders involved in Deleted: develop a governance framework to better coordinate the management of oasis ecosystems Deleted: is needed Deleted: NGOs). Deleted: three Deleted: indicative Deleted: Strengthened governance Deleted: technical capacity for climate-adaptive Deleted: Output 1.1. Climate adaptation

services for oases mainstreamed through codeveloping a governance mechanism¶

Deleted: develop a governance framework that adequately integrates

Page 19 of 54

<ul> <li>Activities The plans will contribute in a bottom-up fashion to integrating climate change adaptation into policies and regulations for casis management in Tunisia. Activities under this output are:         <ul> <li>Undertake stakeholder engagement and consultations to determine updated needs and priorities for the cases within the five delegations</li> <li>Review and update the plans based on the previous activity and other project activities</li> </ul> </li> <li>Output 1.1_2 National-level workshop for all relevant institutions and actors to present the climate change adaptation plans held</li> <li>Output 1.1_2 will utilise two primary methodologies to strengthen institutional leschnical capacity for stakeholders mandated to undertake casis management, including local non-governmental organisations (NGOs) and/or civil society organizations (CSOs), as well as agricultural cooperatives and development development de Development Agricole, GDAs). The two engagement in the dimate and community-based participatory planning (CBPP). Integration of adaptation ind decision-making processes; iii lools for observing and monitoring the effects of climate change, and good adaptation practices, and vi) institutional advection and governance.</li> </ul>
<ul> <li>Undertake stakeholder engagement and consultations to determine updated needs and priorities for the cases within the five delegations</li> <li>Review and update the plans based on the previous activity and other project activities</li> <li>Output 1.1.2. National-level workshop for all relevant institutions and actors to present the climate change adaptation plans held</li> <li>Output 1.1.2 will utilise two primary methodologies to strengthen institutional lechnical capacity for stakeholders mandated to undertake casis management, including local non-governmental organisations (NGOs) and/or civil society organizations (CSOs), as well as agricultural cooperatives and development do Development Aaricole, GDAs). The two engagement in the delegation and community-based participatory planning (CBPP). Institutional priorities for technical capacity development have been defined in tunistals Updated NDC (2021), of which activities proposed under this output will focus on. It integration of adaptation into decision-making processes: ii) tools for observing and monitoring the effects of climate change, and good adaptation practices and vi) institutional methodologies.</li> </ul>
priorities for the cases within the five delegations
Review and update the plans based on the previous activity and other project activities <u>Output 1.1.2 National-level workshop for all relevant institutions and actors to present the climate change adaptation plans held</u> Output 1.1.2 will utilise two primary methodologies to strengthen institutional echnical capacity for stakeholders mandated to undertake oasis management, including local non-governmental organisations (NGOs) and/or civil society organizations (CSOs), as well as acricultural cooperatives and development de Development Agricole, GDAs). The two engagement in the adaptation plan and subnational authorities and communities strengthened through cross-sectoral technical training; and ii) community-based participatory planning (CBPP). Institutional protities for technical capacity development have been defined in Tunista's Updated NDC (2021), of which activities proposed under this output will focus on: ii integration of adaptation into decision-making processes; ii) tools for observing and monitoring the effects of climate change, and good adaptation practices; and vi) institutional decision awareness of the effects of climate change, and good adaptation practices; and vi) institutional decision adaptation include the co-
Output 1.1.2 National-level workshop for all relevant institutions and actors to present the climate change adaptation plans held       Indicative         Output 1.1_2 will utilise two primary methodologies to strengthen institutional <u>lechnical</u> capacity for stakeholders mandated to undertake oasis management, including local non-governmental organisations (NGOs) and/or civil society organizations (CSOs) as well as agricultural cooperatives and development de Development Annoice. GDAs). The two engagement institutional and thorities and communities strengthened through cross-sectoral technical capacity development have been defined in Tunisia's Updated NDC (2021), of which activities proposed under this output will focus on: in integration of adaptation into decision-making processes; ii) tools for observing and monitoring the effects of climate change (as they pertain to oases); iii) monitoring and reporting; iv) education and source.       Deleted: ,         Deleted: , which will also include the co-
Change adaptation plans held         Output 1.1_2 will utilise two primary methodologies to strengthen institutional <u>lechnical</u> capacity for stakeholders mandated to undertake oasis management, including local non-governmental organisations (NGOs) and/or civil society organizations (CSOs) as well as agricultural cooperatives and development groups (Groupement de Development Annoie, GDAs). The two engagement methodologies are. i) cross-sectoral technical capacity development have been defined in Tunisia's Updated NDC (2021), of which activities proposed under this output will focus on: in integration of adaptation into decision-making processes; ii) tools for observing and monitoring the effects of climate change (as they pertain to oases); iii) monitoring and reporting; iv) education awareness of the effects of climate change, and good adaptation practices; and vi) institutional avareness.       Deleted: , which will also include the co-
Output 1.1_2 will utilise two primary methodologies to strengthen institutional echnical capacity for stakeholders mandated to undertake oasis management, including local non-governmental organisations (NGOs) and/or civil society organizations (CSOs), as well as acricultural cooperatives and development groups ( <i>Groupement de Development Aaroole</i> , GDAs). The two engagement methodologies are: i) cross-sectoral technical capacity development have been defined in Tunisia's Updated NDC (2021), of which activities proposed under this output will focus on: i) integration of adaptation into decision-making processes; ii) tools for observing and monitoring the effects of climate change (as they pertain to oases); iii) monitoring and reporting; iv) education awareness of the effects of climate change, and good adaptation practices; and vi) institutional constitutional priorities are consultation and good adaptation practices; and vi) institutional constitutional constitutional consultation and communities are consulted to consultation and subnational authorities and communities strengthened through cross-sectoral training and reporting; iv) education. Deleted: ;: Deleted: , Deleted: , which will also include the co-
Output 1.1.2 will utilise two primary methodologies to strengthen institutional lechnical capacity for stakeholders mandated to undertake oasis management, including local non-governmental organisations (NGOs) and/or civil society organizations (CSOs), as well as agricultural cooperatives and development droups (Groupement de Development Agricole GDAs). The two engagement in the strengthened through consultation and usubnational authorities and community-based participatory planning (CBPP). Institutional priorities for technical capacity development have been defined in Tunisia's Updated NDC (2021), of which activities proposed under this output will focus on: in integration of adaptation into decision-making processes; ii) tools for observing and monitoring the effects of climate change (as they pertain to cases); iii) monitoring and reporting; iv) education are observed and community and good adaptation practices; and vi) institutional Deleted: , which will also include the co-
organisations (NGOs) and/or civil society organizations (CSOs), as well as agricultural cooperatives and development groups ( <i>Groupement de Development Agricole</i> , GDAs). The two engagement methodologies are: i) cross-sectoral technical training; and ii) community-based participatory planning (CBPP). Institutional priorities for technical capacity development have been defined in Tunisia's Updated NDC (2021), of which activities proposed under this output will focus on: i) Integration of adaptation into decision-making processes; ii) tools for observing and monitoring the effects of climate change (as they pertain to oases); iii) monitoring and reporting; iv) education awareness of the effects of climate change, and good adaptation practices; and vi) institutional povernance
and development groups (Groupement de Development Agricole, GDAs). The two engagement methodologies are: i) cross-sectoral technical training; and ii) community-based participatory planning (CBPP). Institutional priorities for technical capacity development have been defined in Tunisia's Updated NDC (2021), of which activities proposed under this output will focus on: i) Integration of adaptation into decision-making processes; ii) tools for observing and monitoring the effects of climate change (as they pertain to oases); iii) monitoring and reporting; iv) education awareness of the effects of climate change, and good adaptation practices; and vi) institutional Deleted: , which will also include the co-
methodologies are:       i) cross-sectoral technical training; and ii) community-based participatory         planning (CBPP).       Institutional priorities for technical capacity development have been defined in         Tunisia's Updated NDC (2021), of which activities proposed under this output will focus on: in       Deleted: ):         Deleted:       ):         Integration of adaptation into decision-making processes; ii) tools for observing and monitoring the       Deleted: ,:         Deleted:       .
planning (CBPP).       Institutional priorities for technical capacity development have been defined in       sectoral training and CBPP         Tunisia's Updated NDC (2021), of which activities proposed under this output will focus on: in       Deleted: ):         Integration of adaptation into decision-making processes; ii) tools for observing and monitoring the       Deleted: ,:         effects of climate change (as they pertain to oases); iii) monitoring and reporting; iv) education,       Deleted: ,:         owermance       Deleted: , which will also include the co-
Integration of adaptation into decision-making processes; ii) tools for observing and monitoring the effects of climate change (as they pertain to oases); iii) monitoring and reporting; iv) education, awareness of the effects of climate change, and good adaptation practices; and vi) institutional Deleted: stakeholders Deleted:, which will also include the co-
effects of climate change (as they pertain to oases); iii) monitoring and reporting; iv) education, awareness of the effects of climate change, and good adaptation practices; and vi) institutional governance.
awareness of the effects of climate change, and good adaptation practices; and vi) institutional Deteted: , which will also include the co-
Deleted:, which will also include the co-
uevelopment of action plans for 29 pases
Output 1.1.3. Cross-sectoral capacity building activities for national and subnational institutions and Deleted: CSOs
stakeholders undertaken. Deleted: 2's indicative
This output will employ several interventions that support community development, livelihoods, and Deleted: 16
oasis ecosystem function by strengthening technical capacity at the community level. Project
project interventions through CBPP. For the public sector, institutional capacity development will Deleted: <#>Implement the CBPP plan and
focus on technical training of national and subnational departments in climate-adaptive management
of oasis ecosystems. For the NGO sector, local NGOs, <u>CSOs</u> , and <u>GDAs</u> will be capacitated to <u>community level for the formulation of participatory action plans in 29 oases</u>
undertake improved management of oasis ecosystems in their respective mandates and projects, alargaid the public and private control of the public and projects, Deleted: <pre>#3. Action plans to combat coasis</pre>
alongside the public and private sectors. Output 1,135 activities include.
- Develop and deliver cross-sectoral training events (4 each year) to project participants, and
government stakeholders on sustainable practices for climate-adaptive oasis ecosystem management, including tools for observation and monitoring, as well as integration of climate
community level to eradicate invasive plant
Output 1.1.4. Capacity assessment and strengthening of existing CSOs in targeted cases for climate
change adaptation management.
are:
Recognising the critical role that these organizations play in casis agriculture and community Organization, this output focuses on CSOs and community-based organizations including agricultural Deleted: community-level
cooperatives and development groups (Groupement de Development Agricole, GDAs). Deleted: and action plans on invasive alien
Undertake a capacity assessment for the CSOs active in the project area
Develop and deliver cross-sectoral training events tailored to the needs of oasis CSOs on     Deleted: deliver community-level training     sustainable practices for climate-adaptive agriculture and Integration of climate change     Deleted: action plans on erosion control
adaptation into decision-making for agriculture and jvelihoods.
Component 2: Concrete adaptation projects
Climate change is affecting the ability of oasis agricultural systems and ecosystems to provide
ecosystem services. To address climate-induced ecosystem degradation and mitigate climate-
related risk, the focus of this component of the project is to improve the efficiency of agrosystems
and ecosystem function in the selected traditional oases, particularly related to water scarcity. The function in the selected traditional oases. ([8]

pilot farms aspect of Outcome 2.1 will demonstrate climate-smart oasis agriculture techniques. Since	Deleted: : Enhanced livelihoods
the location of the farms is not yet determined, the activities under Outcome 2.1 are considered unidentified sub-projects (USPs) and therefore subject to the requirements of the AF's Updated	Deleted: oasis communities through more
Guidance on USPs. In terms of this guidance, these activities are categorised as 'Partially	Deleted: agrosystems
unidentified: specific activity identified, location to be determined. Similarly, the activities under Outcome 2.3 (call for proposals) are also USPs with the same category. USP-related risks under	Deleted: Interventions to improve the efficiency of
Component 2 will only include those risks associated with the project/programme's already fully identified activities. Project funds will support three outcomes and six outputs under this component.	Deleted: networks and combat water deficits implemented
Outcome 2,1: Improved capacity for efficient and climate-smart management of water, biodiversity, and agricultural resources Output 2.1,1. Low-carbon, climate-smart irrigation, systems developed.	Deleted: groundwater analysis will be undertaken to inform the feasibility of recharging aquifers to improve the sustainability of groundwater abstraction.
The objective of this output is to implement interventions that address inefficiencies in the use of water for domestic and agricultural purposes. At the planning level, a detailed <u>irrigation and abstraction feasibility study will be undertaken</u> . The outcomes of this study will be complemented by the co-design and implementation of water-smart irrigation infrastructure and soil moisture conservation to ensure that abstracted water is used efficiently for agricultural purposes. Project	Deleted: Specific interventions to improve irrigation efficiency will include but not be limited to pilot projects for the treatment and recycling of drainage water/greywater, as well as treatment and reuse of wastewater. Similarly,
funds will also be used to upgrade and replace open earthen canals with watertight irrigation pipes.	Deleted: indicative
Output 2.1_1's list of activities is:	Deleted: a detailed groundwater analysis
<ul> <li>Undertake an irrigation and abstraction feasibility study for prioritised oases.</li> </ul>	Deleted: in the watersheds of 29
<ul> <li>Design and install water-efficient irrigation infrastructure at prioritised oases.</li> </ul>	Deleted: 29
<ul> <li>Implement soil moisture conservation techniques such as mulching</li> </ul>	Deleted: Interventions
	Deleted: intensify sustainable
Output 2.1.2. Drought-adapted local biodiversity conserved through improved tools and practices.	Deleted: of
This output's objective is to improve oasis biodiversity and agricultural productivity in prioritized	Deleted: oasis system implemented
cases focusing on date palms, fruit trees, vegetable, and fodder crops, as well as livestock production. The emphasis under this output is on identifying local varieties and cultivars that are drought-resistant and specifically conditioned for water scarcity. New or hybrid varieties will be tested	Deleted: Low levels of intensification and limited knowledge of good agroecology practices
at pilot farms under Output 2.1.3. The activities under Output 2.1.2 are:	Deleted: Output 2.2
Identify and procure drought-resistant crop, fruit, and fodder varieties     Develop trials for the new varieties at the pilot farms     Output 2.1.3. Pilot farms with training programmes on oasis agriculture developed.     Climate change is increasing the vulnerability of climate-sensitive agriculture in Tozeur's traditional oases. Pilot farms will therefore be developed under this output to trial and demonstrate the drought-resistant varieties from Output 2.1.2, along with training programmes that promote specific skills, good practice, and traditional knowledge in oasis agriculture such as safe date palm harvesting and water-efficient irrigation techniques and tools. Partially USPs are recognized, from an environmental and social safeguards and gender policy perspective (refer to Part II, Section K), only locations that are of equal or lower ESS risk to defined activities will be approved for development of pilot farms.	Deleted: aims to use project funds to raise awareness and develop technical capacity at the community level on sustainable agro- ecology. The proposed activities under this output are-fi Undertake community training and a demonstration programme on agroecology and sustainable agricultural practices in 29 oasis communities. Initiate micro-composting and plant disease control projects in 29 oasis communities. Implement palm grove rejuvenation 29 oasis communities, including climate-resilient date
Output 2.1.3's activities are:    Undertake a feasibility and prioritization study to determine the best location for the pilot     farms    Develop and equip the farms    Develop and undertake the training programmes for climate adaptative oasis agriculture     Outcome 2.2: Livelihoods enhanced through income diversification, market access, and skills	palm varietals.¶ Output 2.3. Fire prevention and protection measures implemented¶ Future climate threats are likely to increase the risk of wildfires in arid areas like oases. To ([9]) Deleted: ensure that fire prevention and protection measures are in place in the [10] Deleted: <#>Implement fire prevention and protection measures in in 29 oases.¶ ([11])
development of oases communities	Deleted: to enhance livelihood opportunities promoted

Page 21 of 54

### The diversification of climate-sensitive livelihood activities in traditional oases is an essential aspect of reducing vulnerability to the impacts of climate change at the community level. Outcome employs two outputs to diversify livelihoods in prioritized oases as described below. Output 2.2.1. Traditional good practices in oasis agriculture captured and disseminated. Through the participative stakeholder engagement process under Component 1, this output will codesign a training programme on climate adaptive good practices in oasis agriculture based on traditional knowledge. The activities under this output are. Capture good practice examples from the broader stakeholder engagement and CBPP processes under Component 1 follows: Design a training programme and dissemination strategy to be implemented at the pilot farms under Output 2.1.3 Output 2.2.2. Platform for the marketing of oasis products developed. To strengthen the value chain of the produce from oasis agriculture and products from traditional crafts in the prioritized oases. Output 2.2.2 will establish a platform for the marketing of oasis products that focuses on improved product quality, value-adding aspects, packaging, diversification of by-product recovery activities, and the promotion of ecotourism. The activities under this output are: Undertake consultations at the community level (particularly the private sector) to determine the needs of local producers and business owners regarding the marking platform Design, develop, and launch the platform Outcome 2.3: Support provided for locally implemented interventions at selected oases Project funds will be used to provide capacity strengthening and financial support for concrete adaptation activities at the community level and through CSOs under this outcome. . Activities that can be replicated in other oases in and beyond the Governorate of Tozeur will be prioritised for mplementation. There are two outputs under Outcome 2.3. Output 2.3.1. Capacity assessment and strengthening for climate change adaptation of CSOs in targeted oases. Recognising the critical role that CSOs play in oasis agriculture and as community convenors, this output focuses on improving their capacity for community organization and efficient functioning. The ctivities under this output are: Capacity assessment of all CSOs in the prioritised oases to determine capacity development needs Develop a training and support programme for CSOs Output 2.3.2. Calls for proposals for concrete adaptation interventions developed, advertised, and awarded for implementation A competitive grant facility that will finance concrete income-generating activities for communities will be established under Output 2.3.2. The call for proposals activity is also recognized as partially JSPs and will target disproportionately-vulnerable groups such as women, youth, and the elderly to promote more climate-resilient livelihood activities at the community level by providing financial and <u>technical support for specific local adaptation projects and capacity development in proposal</u> development for community projects and initiatives. While the specific concreate adaptation activities to be funded will be defined at project inception, beneficiary communities will only be able to apply <u>for financial support to implement local initiatives that mirror relevant activities already being</u> mplemented under the project. This approach allows for efficient replication and upscaling of project


Deleted: Project funds will be used to that end under this output to establish a business incubator, prioritising disproportionatelyvulnerable groups, to diversify livelihood activities and catalyse income generation in traditional oases. Based on the outcomes of recent stakeholder engagement at the community level, the incubator will include a competitive grant facility that will finance income-generating activities for communities. Activities under this output are proposed as

Deleted: Establish a

Deleted: incubator for micro-

activities, while ensuring that the project funds only a specific set of activities that have been assessed and approved before implementation commences. From an environmental and social safequards and gender policy perspective (refer to Part II, Section K), only activities that are of equal or lower ESS and gender-related risk to defined activities will be approved for funding. Selection criteria for the grant include but are not limited to: activities and projects that respond to a shared need of a large number of targeted traditional oases; require a relatively high level of technical expertise; exceed the technical capacity of local actors; and whose implementation at the regional level offers an interest in optimizing financial resources. The specific themes of each call for projects and the funding criteria will be better identified during the preparation of the fully developed proposal. Similarly, the call for proposals will prioritise dispropriontately vulnerable groups to diversify livelihood activities and catalyse income generation in traditional oases. Alignment with Tunisian legislation and safeguards concerning the economic and social empowerment of women will be ensured though a cross-cutting approach to gender and women's empowerment (GEWE) to guide the mechanism's approach to planning, programming, and budgets. Activities under this output are proposed as follows:	Deleted: local livelihoods opportunities, especially for women.
<ul> <li>Selection and funding of beneficiaries through a transparent call for proposals process based on the Operational Guide of the project.</li> </ul>	Deleted: (at least 50% women)
Component 3: Data, knowledge, and communication management,	Deleted Improving
The final component under the proposed project comprises one outcome and four outputs, and has	Deleted: Improving Deleted: and the evidence base for oasis management
been refined to include additional information on how the project aims to contribute to the existing body of knowledge on climate-adaptive pasis management and the types of knowledge gaps that	Deleted: two
the proposed project will address. Activities under this component aim to support future replication	Deleted: . The objective
and upscaling of similar projects in Tunisia through knowledge management and effective	Deleted: the
communication targeting national and subnational government, NGOs/CSOs, civil society, and the	Deleted: is
education sector	Deleted: learning by
Project funds will be used to achieve this goal through building the evidence-base for climate-resilient management of basis ecosystems through careful documentation of the processes and results of project implementation, and dissemination of these results through knowledge exchange missions, a communication plan and material, as well as an information portal. Unlike previous components, this component will target basis stakeholders beyond Tozeur and promote the exchange of knowledge and data that supports climate adaptative planning between Tozeur and the governorates of Kebill, Gafsa, and Gabes.	Deleted: . Project funds will be used to achieve this goal through building the evidence-base for climate-resilient management of oasis ecosystems through careful documentation of the processes and results of project implementation, and dissemination of these results through knowledge exchange missions, communication material and an information portal
of oasis ecosystems Documenting and recording of both the process and results of project activities is critical to ensuring that good practice examples and lessons learned can be used in future projects in similar contexts. There are four outputs dedicated to this goal under Outcome 3.1: i) an information platform; ii) a	Deleted: Outcome 3: Improved knowledge and evidence on climate change adaptation in oasis ecosystems Output 3.1 Results and evidence for adaptation in oases ecosystems documented
communication action plan and communication tools; iii) knowledge sharing events; and iv) exchange missions.	Deleted: This output supports that objective with the following indicative activities:
Output 3.1.1. Information platform on new technologies and good practices in climate adaptative oasis management developed To ensure that the project's results and outcomes are appropriately documented and disseminated, knowledge products will be integrated into existing information platforms <sup>34</sup> in Tunisia where such integration is feasible and thematically aligned. If such integration is not possible, a new information platform will be developed using project funds. This output supports the above objective through the following activities:	Deleted: <#>Operationalise the project's monitoring and evaluation (M&E) plan to monitor implementation progress and collect information on cross-cutting gender and safeguards aspects¶ Develop training manuals and guidance for the ecosystem restoration and agricultural intensification activities under Component 2¶ Develop an

Page 23 of 54



Page 24 of 54

ecosystems that in turn provide ecosystem services and support extractive and non-extractive livelihoods such as sustainable/regenerative agriculture and <u>acctourism</u>, respectively. More climateresilient and diversified livelihoods will in turn decrease the reliance of communities in the targeted oases on the state to provide social safety net services. Similarly, the proposed project will improve the ability of participants to generate income.

### Social benefits

Social benefits are also expected to accrue to project beneficiaries, particularly in the agricultural and tourism sectors. The promotion of climate-resilient agriculture and the preservation of traditional agricultural activity is one of the project's key objectives, project interventions will contribute to maintaining and improving small-scale agricultural activity, sustainable and efficient use of scarce water resources, as well as technical capacity development and skills transfer for climate-resilient agriculture. Regarding livelihoods, the project will support the diversification of livelihoods in traditional oases by funding micro-projects and strengthening value chains, by providing a platform

to market oasis products. An additional social benefit will be driven by the project's cross-cutting focus on gender and social inclusiveness (GESI) by promoting more inclusive livelihood practices in traditional oases that will benefit disproportionately-vulnerable groups such as the elderly, youth, and people with disabilities (PWDs).

#### **Environmental benefits**

The project is expected to generate numerous environmental benefits, particularly with regard to the preservation of water resources through improved water efficiency, and reduced abstraction for

Diodiversity. Similarly, the preservation of traditional oases (notably those of Dguech, Tozeur and Nafta), and the maintenance of their ecosystem services will support the protection of the Chott Djérid Ramsar site by preventing downstream siltation. However, since the project includes USPseligible activity under Output (2,1,3 – pilot farms for climate-smart oasis agriculture, considered as Partially unidentified: specific activity identified, location to be determined), there is a degree of environmental-related risk regarding encroachment on protected areas and negative impacts on local biodiversity. This activity will therefore be thoroughly screened at project inception and any siterelated aspects/no-go areas will be included in the environmental and social management plan (ESMP) that will be developed during the fully-developed proposal phase.

### Gender considerations

The project activities will ensure that all stakeholders (local communities, marginalized groups, and women) have equitable access to the benefits of the project. Where barriers have been identified that prevent women and other vulnerable groups from accessing project-derived benefits, mitigation measures for these barriers will be included as part of the Project Management Unit's Procedural Guide. Project implementation will likewise align with WFP's Gender Policy.

During project design, a gender analysis was developed following extensive consultation (refer to Part II, Section C for elaboration on the consultative process undertaken during project development) and participatory planning that facilitated dialogue and ensured that women and other disproportionately-vulnerable groups participated meaningfully in the design of project activities. This includes but is not limited to the proposed grant facility for adaptation projects to diversify local livelihoods opportunities, prioritising women (Output 2.3.2). The consultation process in September 2023 found that although many women are not directly involved in oasis agriculture, they often follow ancestral agricultural practices for other tasks, such as to preserve and process dates and to make date-based soap, as well as to use local plants for medicine practices. Yet, there is no space or venue dedicated to women in which they can express their opinions on issues such as land management and agricultural practices, hence there is a risk that women cannot express their concerns openly because there is no appropriate space for this. To mitigate this risk, female beneficiaries will be encouraged and incentivised to join the CSOs and join or establish women's

Page 25 of 54

Deleted: tourism

Deleted: sector.
Deleted: : the actions carried out

Deleted: to combating soil degradation

Deleted: to

Deleted: , the Finally

Deleted: .

Deleted: deploying training programmes focused on women empowerment and

Deleted: but also with regard to the improvement of oasis ecosystem services. The project will support increased agroecosystem function through the management of invasive alien species and erosion, as well as the implementation of fire protection and prevention measures. Additional environmental benefits include: i) the conservation of indigenous plant biodiversity through the eradication of invasive species; ii) improving the pastoral value and productivity of the rangelands around the oases; and iii) protection of avifauna in traditional oasis agroecosystems, particularly breeding pairs.

#### Deleted: H

Deleted: business incubator for micro-projects (Output 2.4) to diversify local livelihoods opportunities, prioritising women. ¶ Under Component 3, focusing on knowledge management and learning (KML), the project will ensure a gender mainstreaming approach to KML by using the baseline studies on women's needs in oases in Tozeur to knowledge products that adequately include a gender lens. The project will employ a gender expert to oversee gender-specific project activities, as well as to ensure that gender considerations are integrated throughout the project in an appropriately cross-cutting manner.¶

#### associations.

Under Component 3, focusing on knowledge management and learning (KML), the project will ensure a gender mainstreaming approach to KML by using the baseline studies on women's needs in oases in Tozeur to knowledge products that adequately include a gender lens. The project will employ a gender expert to oversee gender-specific project activities, as well as to ensure that gender considerations are integrated throughout the project in an appropriately cross-cutting manner.

#### Alignment with Adaptation Fund policy

Project interventions have been designed in alignment with several key Adaptation Fund policies, including the Environmental and Social Policy<sup>86</sup> (ESP), Gender Policy and Action Plan<sup>87</sup> (GPAP), as well as the Updated Gender Guidance Document for Implementing Entities on Compliance with the Adaptation Fund Gender Policy<sup>88</sup>. The environmental and social aspects of the project and their continuity with the ESP are elaborated in Part II, Section K of this document. Similarly, the project's alignment with the GPAP is discussed in the previous subheading.

#### Avoiding or mitigating negative impacts

The following measures will ensure that project activities are implemented in a way that avoids or mitigates negative social or environmental impacts.

- There will be genuine, not just tokenistic, inclusion of community representatives in project design, implementation, and monitoring. This is enabled through WFP's experience in Community-based Participatory Planning (CBPP) exercises.
- Government collaboration and alignment will be enhanced through the integration of project goals with local development and adaptation plans.
- Technical support will be sought especially in relation to sensitive or specialised services.
   Examples include gender issues, grant-financed projects, and irrigation.
- Grievance and feedback mechanisms will be developed, and communities encouraged to understand and use them.
- During the fully developed project formulation stage, an environmental and social risk assessment will be performed, in accordance with the Adaptation Fund's 15 principles.
- There will be activity-level environmental and social screening for the components' activities at project implementation stage. <u>The ESMP will be reviewed during project implementation</u> for consistency and alignment of proposed mitigation measures with AF ESP. Unidentified <u>Sub-Projects</u> (USPs) will be defined at project inception in coordination with local stakeholders.
- Environmental and social risk management plans, commensurate with the risks assessed, will be developed at project formulation stage.
- Planning, implementation and monitoring of necessary mitigation measures will be identified by means of activity-level environmental and social screening.

# C. Describe or provide an analysis of the cost-effectiveness of the proposed project/programme.

Project interventions have been designed to be cost-effective and efficient to ensure that maximum adaptation benefits are conferred to project beneficiaries, and the project will identify and use appropriate pathways that will allow for replication and scaling up so that more climate vulnerable people across the governorate can benefit. This section describes the project's cost-effectiveness approach, which will be expanded to a detailed analysis in the fully-developed proposal phase. Deleted: , as well as Part II, Section E of this Concept Note

Deleted: as well as control of alien invasive species, fire prevention and control

## Deleted: full

Deleted: Proposed

Deleted: Overall cost-effectiveness has been assessed by means of a high-level cost-benefit analysis (CBA<sup>52</sup>) for the project to determine the economic impact of the proposed interventions and activities.¶

Economic impact is determined based on the difference between two scenarios: a counterfactual scenario corresponding to a situation without the implementation of the project (i.e., a 'business as usual' or 'baseline' scenario); versus a scenario with the project. The difference between these two scenarios represents the costs and benefits attributable to the project. The objective of the CBA undertaken during the development of this project was therefore to highlight the tangible benefits accrued or losses avoided that are directly attributable to the project, and thus its occurrent of the statistical project.

economic profitability. ¶ To aid comparison, the CBA approach reduces all the data under consideration to a single unit, in this case a monetary unit. This means quantifying, as far as possible, the benefits of the project and translating them into monetary values. Project benefits can include but are not necessarily limited to: i) market benefits<sup>53</sup>, and ii) non-market goods<sup>54</sup>, for which quantification is more complex. ¶

This analysis details, as far as possible, all the costs and benefits associated with project implementation. Source data for the CBA was derived from the consultations and technical deliverables used during development of this project concept, as well as relevant literature to ground the approach in good international practice. A summary of the CBA is shown below.

Concerning the quantitative outputs of the CBA study for the proposed project, the evaluation considers the direct and indirect benefits that will accrue from project implementation. These have been classified into benefits that relate to: i) improved supply of ecosystem goods and services; ii) agricultural production and sustainability; iii) socioeconomic resilience; and iv) water resource management. The economic model was developed for a 30-year projection and employs a discount rate of 5%. The discount rate<sup>55</sup> is used to discount a future stream and calculate its equivalent present value, in this case, the net present value is USD 58 million. The results of the CBA are summarized in Table 5 below, demonstrating a positive cost-benefit ratio. Table 5. Overview of cost-benefit analysis (....[12])

Page 26 of 54

The project is also designed to complement and enhance the efficacy of previous and ongoing initiatives in the country by integrating with and drawing on experiences and lessons learned. This approach is strengthened by Component 3's approach to facilitating knowledge management, enabling the activities under components 1 and 2 to become more scalable and sustainable. The project will also map additional stakeholders and partner with a diverse and cross-sectoral range of actors in the private, and civil society sectors, such as CSOs and NGOs, as well as public sector institutions, under components 1 and 2. This will ensure that institutions involved in previous projects of a similar nature help to capitalising on lessons learned from those projects. The project will therefore not have to begin with testing and developing new tools, systems, and approaches that can be costly and timely to adjust into successful models.
Similarly, under components 1 and 2, the project will use a Training of Trainers (ToT) approach to maximize the number of farmers reached through capacity development activities and to ensure long- term sustainability and scalability beyond the project target areas. The project also proposes the rehabilitation and upgrade of existing irrigation systems, an approach which has community buy- in and which has been shown to be more cost-effective than the installation of new infrastructure in

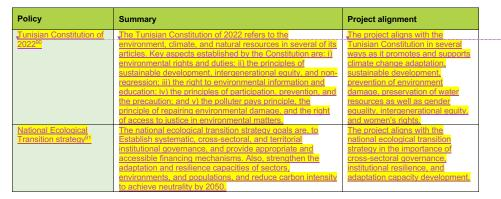
the same localities. Regarding the USP activities under outputs 2.1.3 and 2.3.2 that will be defined at project inception, cost-effectiveness will be a key criterion when defining the location and nature of the activities under

these outputs.

D. Describe how the project/programme is consistent with national or sub-national sustainable development strategies, including, where appropriate, national adaptation plan (NAP), national or sub-national development plans, poverty reduction strategies, national communications, or national adaptation programs of action, or other relevant instruments, where they exist.

The project aligns with several national policies related to climate change adaptation, agriculture, and development in Tunisia. Table 10 presents an <u>abridged</u> summary<sup>89</sup> of how the proposed project aligns with and can contribute to achieving the objectives of key national policies, including the National Adaptation Plan (NAP), Nationally Determined Contribution (NDC), as well as the national Strategic Development Plan.

Table 10. Summary of project alignment with selected national policy



Deleted: Table 6 Deleted: a

Deleted: policies

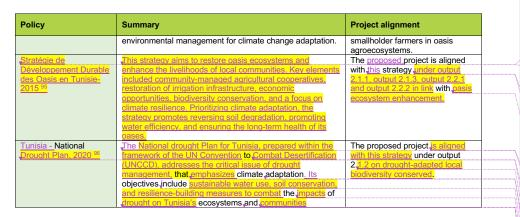
Deleted: The National Climate Change Adaptation Plan (NCCAP) 2021-2023

Deleted: These two strategic documents, which are an integral part of Tunisia's climate policy for the 2030, 2050 and 2100 horizons and which deal with the adaptation of all the key sectors to the expected effects of climate change, consider the oasis ecosystems and are concerned with their economic, social, and environmental components.

Deleted: The NCCAP includes targeted adaptation measures for oasis ecosystems that are consistent with the proposed project's interventions.

Page 27 of 54

Policy	Summary	Project alignment	
Tunisia's Nationally	Tunisia submitted its first NDC to the UNFCCC in 2015 and	The proposed project aligns with	Deleted: is aligned
Determined Contribution (NDC) 2021	updated it in 2021, The NDC includes both mitigation and adaptation actions for an estimated USD 20 billion in international funding needed for its implementation. The list	several cross-cutting aspects of the NDC, particularly with objectives for the sectors under	Deleted: by increasing its mitigation ambi energy efficiency to be achieved by 2030
	of required adaptation measures includes activities related to water resources, agriculture, coastal zones, and tourism,	consideration by the proposed project such as water resources	Deleted: to be taken
	in addition to other cross-cutting measures relating to land- use planning, technology transfer and awareness raising.	management, <u>climate-resilient</u> agriculture, and food security.	
	The updated version of the NDC is gender sensitive and has reflected this dimension in almost all the measures	auronore, and tood security.	Deleted: communications/ Deleted: farming
Strategy for carbon	envisaged. This strategy promotes a low-carbon approach to	The proposed project may realise	
neutrality	development that is resilient to the effects of climate change	mitigation and decarbonisation co-	
and resilience to climate change	for the key sectors of the Tunisian economy. The adaptation objectives and targets identified include the	benefits through livelihood diversification and the potential	
climate change by 2050	oasis landscapes that are the focus of this project. The	reduction of wildfire-related	
(SNBRCC) 2022	eight-pointed resilience star addresses some of the issues facing oasis ecosystems such as water resources.	emissions under Output 2.3.	
	biodiversity, and the energy transition for water extraction.		
Tunisia's 4 <sup>th</sup> National communication as part	The 4th National Communication from Tunisia provides a clear roadmap for the country's climate action plan from	<u>The project aligns with the fourth</u> national communication in	
of UNFCCC <sup>93</sup>	2022 to 2030. Along with the Third Communication in 2019,	adaptation and gender principles.	
	The most relevant aspects are: i) the assessment of		
	vulnerability to climate change impacts and the effectiveness of implemented and yet to be adopted		
	adaptation measures; ii) the overview, and assessment of		
	additional needs in terms of research, awareness, information, and capacity building; and iii) the identified		
	additional needs in terms of governance, funding, and		
National Climate	technology transfer. In 2012, Tunisia developed the NCCS, in which it presents	The project will be aligned with the	
Change Strategy for	the possible future climate scenarios facing the country and	NCCS through the promotion of	
Tunisia (NCCS) 2012 <sup>94</sup>	the energy, agricultural and water strategies that will be needed for a national climate change adaptation and	increased water availability, improved water management and	
	mitigation strategy. Water management is of great	awareness among farmers as well	
	importance in changing farmers' approach to water management and use. The national objective is to	as the promotion of alternative livelihoods that help farmers better	
	encourage farmers to make better use of water, reduce	adapt to climate change.	
	water losses and raise awareness of the importance of		
	water conservation. The NCCS promotes nationally appropriate mitigation measures (NAMAs), with a strong		
	emphasis on employment creation and poverty reduction as		
Strategic Development	a means of adapting to climate change. The Economic and Social Development Plan 2016-2020,	The proposed project is aligned	
Plan (SDP)	drawn up by the Tunisian Ministry of Development,	with three of the five SDP pillars,	
2016-2020	Investment, and International Cooperation, is the country's main development strategy. The PSD defines five pillars: 1)	namely 3, 4 and 5, through the promotion of basic infrastructure	
	improving good governance, administrative reform and the	upgrades; capacity building of	
	fight against corruption; 2) accelerating the adoption of crucial reforms to develop a higher value-added economy;	vulnerable households; promotion of sustainable natural resource	
	3) developing human capital and promoting social inclusion;	management; strengthening of	
	4) reducing regional disparities; and 5) making the green economy a pillar for sustainable development.	farmers' organisations; and monitoring of groundwater levels	
		and institutional capacity	
Otrotogy for the	The strategy has five main shire there is made the	development.	
Strategy for the Management and	The strategy has five main objectives: i) protecting and regenerating soils; ii) combating soil erosion; iii) using	The project is aligned with the strategy through its promotion of	
Conservation of	sustainable soil and water management to protect and add	more efficient irrigation and	
Agricultural Land 2017	value to agricultural land; iv) using runoff and increasing surface, soil and deep-water storage; v) contributing to	intensified agricultural production, improved groundwater	
	biodiversity conservation and promoting sustainable	regeneration, and skills transfer to	



### E. Describe how the project/programme meets relevant national technical standards, where applicable, such as standards for environmental assessment, building codes, etc., and complies with the Environmental and Social Policy of the Adaptation Fund.

The proposed project is aligned with the requirements of the Environmental and Social Policy (ESP) of the Adaptation Fund, as well as the AF's guidance on unidentified sub-projects (USPs). Since the location of activities under output 2.1.3 and the nature of output 2.3.2's activities are undefined compliance with national technical standards will form part of the risk screening exercise at project inception, as well as the environmental and social management plan (ESMP) that will be developed during the fully-developed proposal stage.

In addition, as the Multilateral Implementing Entity (MIE) for the project, will ensure that the proposed project is implemented in accordance with the procedures outlined in the ESP, This includes the requirement that project activities funded by the Adaptation Fund reflect local circumstances and adaptation needs as well as draw upon national actors and capabilities. In line with the prevailing

national legislation in Tunisia, impact assessments will be undertaken for the relevant project activities as per the identified risks (refer to Part II: Section K). This may include but is not necessarily limited to Environmental Impact Assessments (EIAs), and Social Impact Assessments. The proposed project's activities are in line with national social norms, including gender equality and equal access to adaptation benefits. Table 11 summarises the main technical and regulatory standards that the project will align with.

Table 11.

Summary of applicable national standards and project alignment

Regulation/standard	Summary	Project alignment
Environmental Impact Assessment Decree (No. 91- 362 of 1991, amended by Decree 2005)	This decree lists the activities and installations that require environmental impact assessment (EIA) under Tunisian law.	The proposed project has been screened for potential EIA triggers during design and development. No EIA triggers have been identified within the proposed activities, but this will be confirmed during development of the full Funding Proposal <sup>87</sup> .

Page 29 of 54

Deleted: Sustainable Development Strategy (SDS) 2014-2020

Deleted: The SDS has been developed by the Ministry of Public Works and Housing. The main objectives outlined are to improve knowledge of the effects of climate change on different natural environments and to increase resilience to climate change by focusing on the integration of climate change adaptation into development planning.

Deleted: the SDS through Component 3, which defines a knowledge management and learning (KML)

Deleted: for the project to ensure that replication and upscaling potential is maximised for project interventions that are aligned

Deleted: sustainability principles.

Deleted: This strategy promotes a low-carbon approach

Deleted: may realise mitigation and decarbonisation cobenefits through livelihood diversification and the potential reduction of wildfire-related emissions

Deleted: Low Carbon and Resilience Strategy (SNBRCC) 2022

Deleted: development

#### Deleted: 3

Deleted: is resilient to the effects of

Deleted: change for the key sectors of the Tunisian economy. The

Deleted: and targets identified

Deleted: oasis landscapes that are the focus

Deleted: this project. The eight-pointed resilience star addresses some of the issues facing oasis

Deleted: such as water resources, biodiversity,

Deleted: the energy transition for water extraction

## Deleted:

Deleted: , WFP Deleted: , as well as WFP's internal Environmental and Social Sustainability Frameworks.

Deleted: ¶ Given

Deleted: small scale of

Deleted: project's interventions

Deleted: well as their focus on strengthening

Deleted: country's capacity for improved

climate resilience, Deleted: ) are not expected to be necessary for any of the planned interventions. In addition

Deleted: Table 7

Regulation/standard	Summary	Project alignment			
Development Plan Law	Law n°2017-28 of 25 April 2017 approving the 2016-2020 Development Plan. This law makes if possible to integrate sustainable development objectives into national objectives.	Th proposed project is aligned with the development plan law through the translation of the sustainable development objectives into national objectives for a resilient socio-economic and ecological systems.			
Water Code (1975 <u>. as</u> amended)	This code is the overarching legislation governing the water sector in Tunisia. It covers aspects such as the sector's organisation, rights to water, the protection of water resources and the penalties that should be applied should its principles be breached. The 1975 Water Code has undergone numerous amendments, most recently in 2016 the most relevant of which are regarding: I) the fixed tariffs and subscriptions for the price of drinking water, ii) on fixed fees for drinking water subscriptions.	The proposed project is compliant with the Water Code, the main objective being to reduce water losses in the agricultural sector, to promote groundwater replenishment and to raise awareness of the importance of sustainable water management, in particular as a means of building resilience to climate change.	- 		Deleted: A revised water law has been debated in the Tunisian Parliament; in its current form this law is the comprehensive legislation covering the water sector. It covers aspects such as the organization of the sector, rights to water, protection of water resources and sanctions to be applied in case of violation of its principles. All decrees and ordinances that apply to water and wastewater treatment refer to the Water Code
Government Decree No. 2016-626 on Equal Opportunities for Women and Men (2016)	The main objective of this decree is to promote the integration of a gender lens in planning, programming, evaluation and budgeting by adopting a participatory and interactive approach between all actors of public structures and associations active in the field. In August 2022, the Council approved the National Plan "Gender and Climate Change" aimed at ensuring women's economic empowerment through new programmes and projects that enshrine the interdependence between social and climate change.	Procedures for implementing project activities will ensure that all stakeholders, including local communities, marginalized groups and women, have equitable access to project benefits. The project will seek to reduce barriers that may prevent these groups from accessing project benefits, such as access to natural resources, participation in decision-making, or access to employment and income generated by the project as defined in the Project Management Unit's Procedural Guide.	· 	(	Deleted: approach
Environmental Code (Draft bill) <sup>®</sup>	The Environment Code project in Tunisia, published on the website of the Ministry of the Environment on August 3rd, 2023, aims to enhance resilience face of climate change, and promote sustainable development model. Through an applicable text that guarantee the implementation of the international climate engagement. In addition, the establishment of a National Forum for Climate Change Adaptation that will foster coordination national efforts for an effective adaptation intervention.	The proposed project is compliant with the objectives of the Environmental Code, the main objective to enhance the resilience in face of climate change through applicable text that translate the international and national engagement toward climate adaptation and transparency.			

Page 30 of 54

# F. Describe if there is duplication of project/programme with other funding sources, if any.

Since the 1970s, the largeted oases of Tozeur have been the recipients of several socio-economic development projects. These projects have focused primarily on water resources as a basis for dealing with the degradation of oases and improving agricultural output, particularly of Deglet Nour dates. More recent projects have focused on inclusive, participatory development and towards the agroecosystem oasis concept of oases, which highlights the dual biodiversity and agricultural production functions. A brief inventory of the main projects implemented and/or planned is presented in Table 12 order to explore opportunities for synergy with the present climate change adaptation programme and to ensure no duplication.

Table 12. Summary of past and ongoing projects and alignment with the proposed project

Project	Summary	Synergy with the proposed project
Climate change adaptation	In southern Morocco, an innovative	The proposed project will not be
project in oasis zones – PACC-	Adaptation Fund project is helping	implemented in Morocco. Many
ZO (2015)	oasis residents to better cope with	of the lessons learned from the
	drought, returning to the traditional	implementation of this project
Adaptation Fund	system of underground canals,	that also support climate-
	originally designed by Berber	resilient management of oases
	populations almost 2,000 years ago.	
	This rainwater and groundwater	
	<u>collection device, or <i>khettara</i>, built in</u>	
	first century AD, still partially	
	functioning. The project plans to	
	rebuild these canals, strengthen, and	
	extend them to allow irrigation of the	
	land arable crops and the supply of	
	local communities.	
Addressing Climate Change	The project is designed to address the	The proposed project will not be
Vulnerabilities and Risks in	main national adaptation priority on	implemented in any coastal
Vulnerable Coastal Areas of	integrated coastal zone management	areas of Tunisia, so while there
Tunisia (2014)	and takes a three-pronged approach	is no spatial overlap, many of
, , , , , , , , , , , , , , , , , , ,	for building long term resilience of the	lessons learned during this GEF
Ministry of Environment, Coastal	coast. It revises critical national	project can be integrated into
Protection and Planning Agency	regulations on coastal zoning based on	the design stage of the funding
(APAL), Government of Tunisia	impact scenarios generated by coastal	proposal. In particular, the GEF
United Nations Development	models and develops local adaptation	project's knowledge
Programme (UNDP)	plans for Tunisia's most vulnerable	management and local
Global Environment Facility (GEF)	coastal locations.	adaptation planning aspects.
Hydraulic infrastructure in the	Project to restore and strengthen the	Large-scale hydraulic and
oases of southern Tunisia	resilience of 37 oasis ecosystems and	hydro-agricultural infrastructure
(2019)	improve access to water resources in	project. Complementarity and
European Bank for	the four southern governorates. The	synergy will be achieved in the
Reconstruction and Development	Project will improve access to irrigation	interweaving of large-scale
(EBRD)	water for more than 30,000 farmers	water infrastructure and
Ministry of Agriculture, Hydraulic	and their immediate families living in	community-based climate
Resources and Fisheries	the basin concerned and will bring	resilience projects, the actions
	considerable economic and social	of which will be lessons learned
	benefits.	by the populations for future

Deleted: traditional
Deleted: the Djérid

Deleted: here in

Project	Summary	Synergy with the proposed	
,		project	
		"climate-smart" good practices in response to climate disruption	
Improving the sustainable management of natural resources and promoting the diversification of livelihoods in targeted traditional oases (2020)	The project is structured around six priority areas, selected within the framework of a participatory and constructive approach, and capitalises on the results of the various studies carried out on oasis development issues, the achievements of the Sustainable Management of Oasis	The project was completed in 2020 and has several lessons learned that will be taken into account during development of this project.	Deleted: WAHA
Environment Government of Tunisia, GEF World Bank	Ecosystems (GDEO) project and the multi-stakeholder consultations.		······································
Towards climate-resilient agriculture and livelihoods in Southern Tunisia Green Climate Fund (GCF) Funding Proposal under	The project proposes to provide water- related infrastructure to the Tameghza region of Tozeur, including cisterns, wells, and boreholes for drinking water supply. The project will also develop watersheds through water and soil conservation works and flood risk	Complementary with the Water Infrastructure in the Oases of Southern Tunisia project, in the sense that the PRAC and PAC (water resources) proposals in Tozeur are climate resilience	Deleted: Integrated rural development in the delegation of Hazoua and Tameghza in the governorate of Tozeur¶ ¶ Italian Cooperation
consideration (2023) FAO_Ministry of Agriculture, Hydraulic Resources and Fisheries	reduction.	actions and good practices for the efficient management of the resource at the community level.	
Economic, Social and Solidarity Insertion for Resilience in the Governorate of Kairouan (2021)	The goal of the project is to contribute to poverty eradication in the Kairouan region through providing the rural poor the means to adapt to climate change	There is complementarity with several of the proposed project's activities and outcomes, without any spatial duplication. Lessons	
Adaptation Fund Ministry for Agriculture Water Resources and Fisheries (MAWRF) International Fund for Agricultural Development	through sustainable environmental management and livelihoods. The project will protect against the negative climate change impacts by simultaneously improving ecosystem functions, promoting sustainable land management (SLM) and protecting rural climate vulnerable livelihoods.	learned will be taken into account during development of this project.	

## G. If applicable, describe the learning and knowledge management component to capture and disseminate lessons learned.

Component 3 of the proposed project is dedicated exclusively to knowledge management and learning. The primary objective of this component is to support future replication and upscaling of similar projects in Tunisia through sustainable <u>data</u>, knowledge, and communication management,

Project funds will be used to achieve this goal through building the evidence-base for climate-resilient management of oasis ecosystems through careful documentation of the processes and results of project implementation, and dissemination of these results through knowledge exchange missions, communication material and an information portal. The activities under this component of the project recognise that project-related knowledge must be co-generated in a bottom-up fashion if the knowledge products are to be authentic and achieve the required impact. The project therefore

Page 32 of 54

Deleted: and learning

emphasises a co-development process that closely involves beneficiaries and participants in both the generation and dissemination aspects of knowledge management and learning. In addition, a centralised knowledge management portal will be established under the project to ensure that knowledge and lessons generated through the project are widely accessible, adopted and used beyond the project lifespan.

### H. Describe the consultative process, including the list of stakeholders consulted, undertaken during project preparation, with particular reference to vulnerable groups, including gender considerations, in compliance with the Environmental and Social Policy and Gender Policy of the Adaptation Fund.

#### **Consultation process and timelines**

The proposed project has adopted a consultation process based on inclusive and participatory methods to ensure buy-in and ownership of project interventions at beneficiary level. Between May and November 2022, an intensive, cross-sectoral consultation exercise was undertaken at the community level in the 29 traditional oases of the Governorate of Tozeur (Figure 11). This approach has allowed the project to prioritise the needs of individual oases and select appropriate locations for each intervention, as well as to ground-truth secondary data and generate new primary data to inform project design. Similarly, consultation with government and non-government project partners has been extensively undertaken during the development of the proposed project.

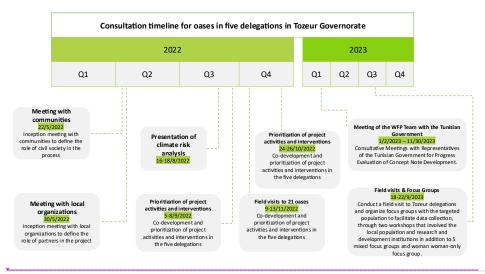


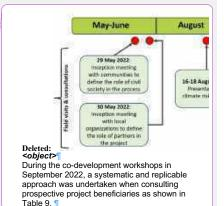
Figure 11. Consultation timeline for the 29 traditional oases of the Governorate of Tozeur

Consultations for the optimisation of the project design

Following consultations with representatives of the Tunisian Government to optimise the design of the project activities and prioritize areas of interventions, an additional field consultation package

Page 33 of 54

Deleted: Figure 8).



was carried out, after consulting with the Tunisian Government. Subsequently in the five target delegations in the governorate of Tozeur during September 2023. The stakeholders' and field consultation package was implemented helped to collect gather additional data and information to strengthen the development of the funding proposal and validate the relevance of the proposed activities to the target population. Two workshops were co-organised with the National Coordination Unit on Climate Change (UGPO-CC) to engage co-facilitated two workshops to involve concerned relevant public, community, and research and development institutions. In addition, focus group discussions (FGDs) were organised held to collect feedback from the smallholder farmers and rural women who are the main target group of the project.A summary table of the constitution structure. components and key findings is provided below.

Table 13. Summary of the structure and key findings of the consultation missions for optimisation of the project design


Cumment of enumerable and a

Markahan aanat

Deleted: workshop components and outcomes

Norkshop aspect	Summary of approach and outcomes	
Structure and	A two-day workshop and two FGDs per delegation (total 10) were conducted in the	Deleted: Introduction
	five target delegations in Tozeur. In selecting participants for the FGDs, priority was	Deleted: <#>A discussion to clarify and simplify the
	given to smallholder farmers in vulnerable oases. These farmers were contacted	concepts, the approach and the results was initiated
	through local associations, GDAs <sup>99</sup> . Gender balance was prioritised to gain insights	It was important that the participants had a clear an
	on how to target programmes are relevant and would affect both men and women of	concise idea of the challenges of adaptation to climate
	different age groups.	change in the oases of Tozeur.
		Introduction with the presentation of the results of the
	Four main groups of stakeholders were identified for this project that include:	vulnerability study Assessment of vulnerabilities and
	<ul> <li>National Coordination Unit on Climate Change (UGPO-CC) (Government)</li> </ul>	risks in the traditional oases of the Governorate of Tozeur
	<ul> <li>Scientific research centres (Universities/research centres)</li> </ul>	Focus on the evolution of the climate in Tozeur, the
	<ul> <li>Civil society, GDAs/Agricultural Coops, experts, activists, women's</li> </ul>	impacts of climate change, vulnerability and risk
	associations (NGOs/CSOs)	calculation and prioritization of delegations.
	<ul> <li>World Food Programme (Development actor)</li> </ul>	Insertion of the exercise in the framework of the
	<ul> <li>Entrepreneurial and SMEs financial institutions (Private sector)</li> </ul>	national strategy for the sustainable development of
	<ul> <li>Community representatives</li> </ul>	oases in Tunisia: a brief presentation of the strateg
		explain the articulations and coherence of the
	For a relevant and inclusive stakeholders' consultation, basic principles were adhered	exercises.¶
	to, to the extent possible, in engaging the participants during the meetings,	Debate and exchange: interventions to clarify concepts, present issues, and answer participants'
	workshops, and group discussion. These included organising mixed and female-only	questions
	focus groups in respect of cultural norms and local tradition; considering appropriate	Results: understanding of the mission's mandate,
	timing, location, format, ways of communication, form and media; ensuring balanced	mastery of the impacts of climate change on oases
	representation of all concerned gender and age groups in meetings; engaging key	visualization of impacts, prior adjustments, validation
	gender-focused stakeholders and expertise; and partnering with women's	
Th so so so so so so so so so so so so so	associations and local institutions.	
	The workshop discussed in the first day the impacts of CC on oasis ecosystems and	
	solutions envisaged to strengthen their resilience, which included a group work	
	session to develop a matrix for the output from four working groups that answers or	
	provide feedback, with substantiating evidence, on proposed activities, targeting and	
	selection, cross-cutting issues (environment, gender, and youth), and main	
	suggestions and key concerns. Building on the key takeaways from the first day, a	
	more technical consultation was held at the Regional Center for Research in Oasis	
	Agriculture in Deguache (CRRAO) on the following day to discuss the role of scientific	
	research in the planning and implementation of adaptation actions for oasis	
	ecosystems. A total of over 45 male members and 15 female members participated in	
	the workshop. In parallel and in following days, two FGDs were carried out in the	
	each of the five target delegations that included a women-only focus groups to	
e e e e e e e e e e e e e e e e e e e	discuss issues that are affect women more and what are the potential solutions that	
	are gender-sensitive and gender-transformative. The FGS engaged 29 male and 37	
	female community members in local associations, in pilot demonstration plots, or in	
	their farmers in the oases.	

Page 34 of 54




complemented the 2022 consultations. We wanted to ensure that women representing all the different groups were consulted, therefore we carried out Focus Group Discussions (FDGs) in five delegations in the Tozeur Governorate (the five delegations that have traditional oases). In this way, we were able to perceive similarities and differences between the five delegations. These consultations took gender considerations into account, adhering to several principles:

 Need for mixed and female-only focus groups, respecting cultural norms and local traditions 5 mixed groups and 5 female-only focus groups were organised.

Prospective project participants and beneficiaries expressed several interrelated needs during the abovementioned consultations. These needs are summarized<sup>58</sup> below:

Page 35 of 54



I. Provide justification for funding requested, focusing on the full cost of

Page 36 of 54

 Deleted: sustainable

 Deleted: fire prevention and protection, as well as eradication of invasive alien species

 Deleted: component

 Deleted: n

 Deleted: and 3);

 Deleted: sustainable groundwater abstraction and ...

 Deleted: ).

#### adaptation reasoning.

# Component 1: Institutional capacity building for oasis management in the public sector and civil society

Baseline scenario (without Adaptation Fund resources)

# The national government and regional bodies in Tunisia are aware of the threats posed by climate change to the sustainable development of the region. While constituting technically skilled calibres, the government of Tunisia currently has limited capacity to systematically implement tangible adaptation solutions for improved management of oasis <u>ecosystems</u>. This is largely because national- and local-level decision-makers, as well as vulnerable communities, have <u>stretched</u> resources and limited institutional capacity for the effective and efficient implementation of these solutions.

<u>Moreover</u>, given the magnitude of social (high poverty rates, limited access to public services, social unrest in some parts of the area) and economic (balance of payments, budget deficits, high unemployment, and limited access to public services) problems, there is less concerted action to promote adaptation efforts to the inevitable consequences of climate change. Given the constrained policy framework and limited technical and institutional capacity of the public sector in Tunisia as well as vulnerable communities to adapt to climate change threats, it is unlikely that effective on-the-ground adaptation actions will be implemented in the absence of external support.

#### Additionality (with Adaptation Fund resources)

AF resources will be used to strengthen the technical\_and\_institutional capacity of national and subnational government, as well as vulnerable community levels for improved management of oases accessions. This will be achieved through cross-sectoral capacity-building initiatives, which will be implemented at national, delegation, and governorate levels and within vulnerable communities in the oases of Tozeur. The project will produce a strengthened evidence base for sustainable management of basis ecosystems, as well as knowledge products that can contribute to the revision of key policies on biodiversity conservation and water management. AF resources will be essential to invest in these efforts, which will not be undertaken in their absence, given the limited resources available to the Tunisian government as a whole.

Component 2: Concrete adaptation activities that promote the adoption of climate

### adaptation and livelihood enhancement measures

#### Baseline scenario (without Adaptation Fund resources)

Climate change impacts are intensifying in the region, making climate-sensitive livelihoods like agriculture increasingly marginal. In the southern areas of Tunisia, already common droughts are projected to become more frequent, reducing soil humidity, accelerating desertification, negatively impacting agricultural productivity, and placing further pressure on limited groundwater resources<sup>101</sup>. Oases are likely to be acutely affected by these impacts, as is identified in Tunisia's 3<sup>rd</sup> and 4th National Communications which is of particular concern given their socio-economic importance in otherwise arid and marginal areas. The combination of all of these climate impacts is likely to lead to a range of consequential socioeconomic impacts, including reduced food security and economic development, fewer livelihood opportunities and an increase in conflict over already scarce resources. Without urgent investment into strengthening climate-sensitive livelihood activities, the knock-on effect of acute and chronic climate change impacts will severely affect the ability of vulnerable oasis communities to sustain their livelihoods. These issues are compounded by limited access to finance and alternative sources of income, limited levels of awareness on climate change, as well as the disproportionate vulnerability of women, the youth, the elderly, and people with disabilities.

Page 37 of 54

Deleted: Strengthening institutional and technical...

Deleted: Currently, the Deleted: of

Deleted: agroecosystems

Deleted: technical and

Deleted: The national government and regional bodies are moreover aware of the threats posed by climate change to the sustainable development of the region. However

Deleted: agroecosystems.	
Deleted: a	
Deleted: level	
Deleted: oases agroecosystems	
Deleted: ecosystem and agrosystem renewal	

Deleted: Adopting

#### Additionality (with Adaptation Fund resources)

Proposed project interventions under Component 2 will contribute to developing more climateresilient livelihoods in the cases of Tozeur. By improving the efficiency and sustainability of irrigation, as well as promoting good practices in agricultural production and financial support for similar concrete adaptation sub-projects. AF resources will contribute to a transformative shift in the climate resilience of communities that rely on the casis ecosystems. Similarly, the project will strengthen the supply of ecosystem goods and services provided by casis ecosystems in Tozeur through the introduction of drought-resistant crops and the conservation of local casis biodiversity. Further activities funded under Component 2 that will decrease the reliance on climate-sensitive agriculture

is the income diversification by establishing a <u>call for proposals</u>, prioritising disproportionatelyvulnerable groups, <u>for projects</u> to diversify livelihood activities and catalyse income generation in traditional oases.

## Component 3: Data, knowledge, and communication management,

# Baseline scenario (without Adaptation Fund resources)

The evidence base for sustainable use of oases and climate-resilient livelihoods is scarce in the Tunisian context. Without concerted effort behind and investment in strengthening technical capacity for improved governance of oasis agroecosystems, as well as supporting efforts to reduce the climate-sensitivity of the livelihood activities of the most vulnerable communities, the opportunity to develop a robust evidence base for these kinds of interventions will not be realised. It is therefore likely that there will be no action under the baseline scenario, to promote efficient water resource use that could illustrate the costs and benefits of such adaptation measures over time in oases.

#### Additionality (with Adaptation Fund resources)

AF resources would facilitate the engagement of local communities and the dissemination of information generated on the cost-effectiveness of different interventions on the ground, enabling government and regional bodies to integrate nationally and regionally appropriate adaptation knowledge into their climate change strategies. This will facilitate the translation of conceptual adaptation measures into action on the ground, thereby increasing the resilience of vulnerable populations in oases to climate change threats. The results of the activities and interventions under Component 3 will allow the project to be upscaled and/or replicated in other parts of Tunisia and the region.

# J. Describe how the sustainability of the project/programme outcomes has been taken into account when designing the project/programme.

Long-term sustainability has been addressed in the project design by: i) actively involving prospective project beneficiaries in the co-design of proposed activities and implementation arrangements <u>Inrough a series of consultations in 2022 and 2023</u> <sup>102</sup>; ii) targeting technical capacity at the community level to ensure that stakeholders have adequate knowledge and skills to sustain the benefits of project interventions; iii) targeting community training extensively on climate-resilient techniques for water and agricultural management specifically adapted to oases; and iv) maintaining skills in water-efficient irrigation technology, including maintenance and upkeep of this infrastructure and equipment. The project ensures sustainability through the community-based participatory approach promoted in all project activities, which enables communities and local authorities to take ownership of the project results. The sustainability of the project is enhanced by the sustainable land management and soil and water conservation approaches that are promoted and form the core of the sustainable environment and resource management approach to building resilience to future climate shocks.

Long-term sustainability will be pursued through institutional development and capacity-building programs designed to create a critical mass of effective practitioners and users, and among all

Page 38 of 54

# Deleted: groundwater abstraction and Deleted: sustainably intensifying Deleted: agroecosystems. Deleted: by implementing fire and degradation prevention measures, Deleted: agroecosystems Deleted: business incubator

#### Deleted: Improving

Deleted: and the evidence base for oasis management...

Tunisia. Several pro project's outcomes demonstration trials the capture and cura 3. <b>K. Provide an ov</b> <b>identified as bei</b> A preliminary screen as a result of the pi	verview of the environm roposed project is presented	acity gaps under Part I, which defines thematic itals NDC and National Capacity Building Plan for eeds defined in these policies. Replicability of the e dissemination of lessons learned from the field ement systems adopted by the beneficiaries, with formation portal to be developed under Component nental and social impacts and risks ect/programme. nental and social impacts and risks that may arise below, with an overall ESS rating of Category B enental or social risks and/or impacts.	Deleted: C (minimal or no
measures). The E Environmental and Gender-differentiate applicable because means that only loc: be approved. At ful (ESMP) will be dev monitoring and repo of the proposal; and	S screening was undert Social Principles, and Gende d risks are also be reflecte the project includes two out ations and activities that are c lly-developed proposal stage, veloped and include but not ring thereof) for the risks ider	ible, and readily addressed through mitigation taken in accordance with Adaptation Fund's or Policy, as well as WFP's ESS screening tool, ad in the table below. ESS Category B is also tputs (2.1.3 and 2.3.2) with USP activities, which of equal or lower ESS risk to defined activities will , an environmental and social management plan t be limited to: i) risk mitigation measures (and intified through the risk screening and assessment ing, assessment and mitigation of the USPs under roject.	Deleted: ). This Deleted: .
Table 14. Environmenta			
environmental and social	l and social impacts and risks identifi No further assessment required for compliance	fied Potential impacts and risks – further assessment and management required for compliance	
Checklist of environmental and social principles Compliance with the Law	No further assessment	Potential impacts and risks – further assessment and management required for	Deleted: Section D

Cheeklist of	No further concerns	Detential imposts and viales further	1									
Checklist of environmental and social principles	No further assessment required for compliance	Potential impacts and risks – further assessment and management required for compliance										
		measures that need to be in place to minimize this risk. This can encourage more women to work in agriculture.										
Access and Equity		X (low, risk) The proposed project is not expected to prevent beneficiary communities from accessing basic			<b>D</b>	Deleted: to no	Deleted: to no	Deleted: to no	Deleted: to no	Deleted: to no	Deleted: to no	Deleted: to no
		health services, clean water and sanitation, energy, education, housing, nor adversely affect working conditions and land rights. Project beneficiaries of the proposed project are decision-makers, first responders and climate vulnerable local communities. Within these groups, there is a risk that certain decision-makers and community members may benefit more than others, as a result of entrenched systems of privilege, access, and										
		authority. For instance, the presence of women in local governance and the political scene in the Governorate of Tozeur remains weak, despite their		 	st	stakeholders were		stakeholders were engaged during the	stakeholders were engaged during the develo		stakeholders were engaged during the development	stakeholders were engaged during the development of
		important contribution to the local economy and the preservation of the oases' biodiversity <sup>100</sup> For example, specific female-only FDGs were organized to understand context-specific gender norms and										
		negualities and how to avoid the risks to increase <u>hese inequalities.</u> These engagements will be continued during the development of the full										
Marginalized and		proposal to ensure that project activities deliver equitable adaptation benefits to all. X (low risk)	-									
Vulnerable Groups		There is a risk that vulnerable and marginalised groups will have disproportionate constraints on their access to project activities. For instance, the legal situation and customary norms are major										
		obstacles that women face because there are certain gender norms deeply embedded in society which do not allow women to control resources or have decision-making positions, marginalizing them										
		even more. This risk has been considered during the development of this Concept Note and mitigation measures will develop further during full funding										
		proposal to ensure that marginalised and vulnerable groups, particularly women, the youth and people living with disabilities, will not be adversely affected by project activities. Instead, these marginalised groups will be prioritised to benefit from responsive										
		climate change adaptation interventions implemented under the project. To avoid the exclusion of marginalised communities, these groups have been involved during Concept Note										
		Development and will be involved in the community consultations carried out during the preparation of the full project proposal to ensure equitable participation and that social impacts do not unjustly										
		participation and that social impacts do not unjustly impact on marginalised and vulnerable groups.	]									

Checklist of environmental and social principles	No further assessment required for compliance	Potential impacts and risks – further assessment and management required for compliance												
		Additionally, these marginalized and vulnerable	1											
		aroups will be directly and actively involved in decision-making throughout project implementation.												
		allowing their perspectives to be prioritised and, therefore, ensuring they have access to project												
		activities.												
	×/ ···		_											
Human Rights	X (no risk) No activities are or will be included													
	in the design of the proposed project that are not in line with established													
	international human rights, and that				Deleted:	Deleted: .	Deleted: .	Deleted: .	Deleted: .	Deleted: .	Deleted: .	Deleted: .	Deleted: .	Deleted: .
	discriminate against women because of their sex. Moreover, the													
	proposed project will promote the													
	basic human rights of access to food, water, and information.													
Gender Equality and		X (moderate risk)	-	 	Deleted:	Deleted: low to	Deleted: low to	Deleted: low to	Deleted: low to	Deleted: low to	Deleted: low to	Deleted: low to	Deleted: low to	Deleted: low to
Nomen's Empowerment		This project acknowledges that there are a set of ssues specific to women in the traditional cases of								Deleted: Since the proposed project is targeting				
		Tozeur, which need to be highlighted because of			commun	communities where me	communities where men occupy th	communities where men occupy the majori	communities where men occupy the majority	communities where men occupy the majority	communities where men occupy the majority	communities where men occupy the majority	communities where men occupy the majority	communities where men occupy the majority
		their vulnerability to climate change. For instance, women and women-headed households are most												
		affected by a drop in income due to the impact of												
		olimate change on agricultural production, as they depend on income from their handicrafts and by-												
		products they produce and sell. Moreover, although												
		many women are not directly involved in some agricultural tasks, they often follow ancestral												
		agricultural practices for other tasks, such as to preserve and process dates and to make date-												
		<u>based soap, as well as to use local plants for</u>												
		medicine practices. Yet, there is no space or venue dedicated to women in which they can express their												
		opinions on issues such as land management and												
		agricultural practices, hence there is a risk that women cannot express their concerns openly												
		because there is no appropriate space for this. To												
		mitigate this risk, women will be encouraged to join the CSOs, and to join women's associations. Also,												
		since the proposed project is targeting communities												
		where men occupy most of the leadership positions, there is a risk that women will not receive equitable												
		adaptation benefits under the proposed												
		interventions. To mitigate this risk, gender equality												

Checklist of environmental and social principles	No further assessment required for compliance	Potential impacts and risks – further assessment and management required for compliance			
		and women's empowerment will be promoted and include more details during the development of the full proposal and further stakeholder consultations. Furthermore, proposal preparations and project activities have been designed to encourage and enable the meaningful participation of women, as well as the active participation in technical assessments and capacity-building activities.			
Core Labour Rights		X (no risk) National- and local-level governments as well as vulnerable communities will be involved in the operation and maintenance of project interventions. Although unlikely, these individuals may be exposed to the risk of accidents in implementing project interventions.			eleted: low
		Core labour rights will be respected and considered in project design and implementation. All relevant project stakeholders will be involved in the design of project activities to ensure that relevant labour			
ndigenous Peoples		legislation is adhered to. X (no risk)			eleted: low
luigenous reopies		Tunisia has gone through a long process of			eleted: Indigenous
		assimilation of different ethnic groups, such as the			eleted: , and
		Amazion population, into the culture and civilisation of the Arab and Muslim identity. These communities			eleted: specific
		continue to co-exist and are not generally discriminated against. In the Governorate of Tozeur, groups ethnically different from the Arab majority are integrated into society and were consulted	/	/// 0     ir	eleted: ensure safe community consultations by btaining Free Prior and Informed Consent (FPIC) Il communities involved as part of the initial stages nplementation. The process will be repeated prior ny initial engagements
		throughout the design of project interventions <sub>k</sub> As a result, the project activities are reflective of the		$\gamma >$	Deleted: occur as part of
		needs of <u>all of</u> these communities. The project will make sure that different groups, regardless of their	/		beleted: . Further compliance of the project with the ghts of
		ethnicity, are able to participate during all stages, from project design to implementation, ensuring that indigenous people are equal to all other people and that there is no risk of discrimination Furthermore.		a tt	eleted: peoples will be ensured by aligning project ctivities with the rights and responsibilities outlined ne UN Declaration on the Rights of Indigenous eoples and
		this project poses no threat to indigenous peoples' right to maintain and strengthen their distinct			eleted: applicable national
		political, legal, economic, social and cultural		(I	eleted: international instruments.
		institutions.			eleted: X (low to no risk)¶
Involuntary Resettlement	X (no risk) No activities are or will be included in the project design that will result in involuntary resettlement.		/	ir   p   re	he project is not expected to have any negative mpact on natural habitats, including those: i) legally rotected; ii) officially proposed for protection; iii) ecognised by authoritative sources for their high onservation value, including as critical habitat; or i
Protection of Natura Habitats	ų	K (low risk) The project is not expected to have any negative impact on natural habitats, including those; i) legally protected; ii) officially proposed for protection; iii) recognised by authoritative sources for their high conservation value, including as critical habitat; or w) recognised as protected by traditional or	/	re lo ir e p p	onservation value, including as critical natolite; or i ecognised as protected by traditional or indigenous ocal communities. Project activities will also avoid throducing invasive plants by only using local and digenous species. The proposed project approach nvironmentally positive and is expected to have a ositive impact on the environment by restoring or rotecting the ecosystem services generated by oa groecosystems.

Checklist of environmental and social principles	No further assessment required for compliance	Potential impacts and risks – further assessment and management required for compliance		
		Indigenous local communities. However, since the project includes a USP output with undetermined locations/target sites (Output 2.1.3 – pilot farms for climate-smart casis agriculture), prospective target		
		sites will be assessed from a protected areas (PAs) perspective to ensure that no PAs are negatively impacted by the pilot farms. Similarly, project		
		activities will avoid introducing invasive plants by only using local and indigenous species.		
Conservation of Biological Diversity	¥	X (low risk) Tunisia is party to the United Nations Convention on Biological Diversity, and the project has been designed to align with those principles. The action plans developed under the project will require only indigenous species to be used in all restoration activities to ensure minimal ecological impacts.	T B tc d ir	eleted: X (low to no risk) unisia is party to the United Nations Conventio iological Diversity, and the project has been de o align with those principles. The action plans eveloped under the project will require only idigenous species to be used in all restoration ctivities to ensure minimal ecological impacts.
		However, since the target sites for pilot farms under USP-eliaible Output 2.1.3 are undetermined, they will be screened to determine whether the proposed locations threaten local biodiversity in any way, and the pilot sites (re)located accordingly.		
Climate Change	X (no risk) The project will contribute to climate change adaptation efforts in Tunisia and has been designed in line with national priorities established in the country's NDC, NAP and the National Climate Change Strategy for Tunisia.			
Pollution Prevention			D	eleted: low to
and Resource Efficiency	The project will contribute to resource efficiency and pollution prevention and has been designed in line with national priorities established in the country's NDC. NAP and the National Climate Change Strategy for Tunisia.		a ir n s a p	eleted: Project activities are not expected to reary ny significant pollution. Project design of tangib terventions such as the improvement of irrigati etworks will ensure that all applicable internation tandards are met for maximising resource effici nd minimising waste production and the release ollutants, including carbon emissions.
Public Health	X (no risk) Project activities will have no foreseeable negative effect on public health. Activities under Component 2 will likely improve public health through the improvement of water quality and improved food security from increased agricultural productivity and livelihood diversification.			eleted: low to
Physical and Cultural Heritage	X (no risk) A central aspect of the project's objective is to preserve the function of traditional oases in Tozeur. Proposed project interventions are therefore not expected to cause any			eleted: low to

Page **43** of **54** 

# PART III: IMPLEMENTATION ARRANGEMENTS

# A. Demonstrate how the project/programme aligns with the Results Framework of the Adaptation Fund

The proposed project's overall and specific objectives, as well as the anticipated project outcomes align favourably with several Fund outcomes (2, 3, <u>6</u> and <u>8</u>) and outputs (<u>2.2</u>, <u>3.2</u>, <u>6.0</u>, and <u>8.0</u>). Table 15 cross-references the objectives and outcomes of the proposed project to the respective fund outcome and output, including the relevant project and fund indicators and the corresponding amount of funding requested.

Table 15. Overview of alignment between the project's objectives and outcomes with the Adaptation Fund Results Framework

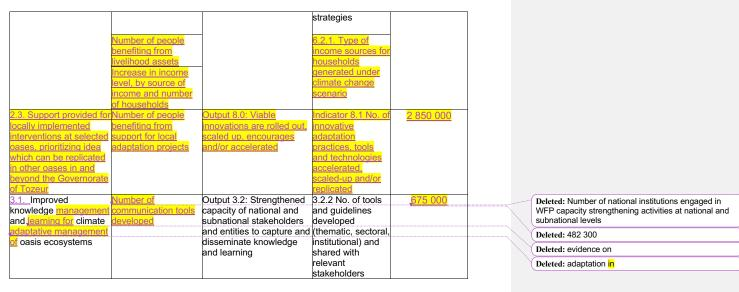
Deleted: 6	
Deleted: 4	
Deleted: 6	
Deleted: Table 10	

Project Objective(s)	Project Objective Indicator(s)	Fund Outcome	Fund Outcome Indicator	Grant Amount (USD)			
Specific Objective 1:	Number of people	Outcome 2: Strengthened	2.1. Capacity of	<mark>,1 475 000</mark>			Deleted: To
Strengthen institutional	with enhanced	institutional capacity to	staff to respond to,				Deleted: Number of national policies, strategies,
and technical capacity	capacity for climate	reduce risks associated	and mitigate				programmes and other system components
for oasis management in	<u>adaptive oasis</u>	with climate-induced	impacts of,		\ \		contributing to zero hunger and other SDGs enhanced
the public sector and	<u>ecosystem</u>	socioeconomic and	climate-related				with WFP-facilitated South-South and triangular
civil society (Component	management	environmental losses	events from				cooperation support
1)			targeted			Y	Deleted: 3 217 500
			institutions				
	1		increased				

Page 44 of 54

Specific Objective 2:	Number of project	Outcome 8: Support the	8. Innovative	6 170 000		(Deleted: To
Implement concrete adaptation activities that	participants benefitting from	development and diffusion of innovative adaptation	adaptation practices are rolled			Deleted: WFP Climate Resilience Capacity Score (CRCS)
promote the adoption of climate adaptation and	concrete adaptation assets and activities	<u>practices, tools</u> and technologies	out, scaled up, encouraged and/or			Deleted: 6: Diversified
livelihood enhancement measures (Component			accelerated at regional, national			Deleted: 6.2. Percentage of targeted population with sustained climate-resilient alternative livelihoods
<u>2)</u>			and/or subnational			Deleted: 4 244 800
			level			Deleted: strengthened livelihoods
		Outcome 6: Diversified and strengthened	6.1 Percentage of households and		\ 	Deleted: sources of income for vulnerable people in targeted areas
		livelihoods and sources of income for vulnerable people in targeted areas	communities having more secure access to livelihood assets 6.2. Percentage of targeted			
			population with sustained climate-			Deleted: To improve knowledge management
			resilient alternative			Deleted: 2
Specific Objective 3:	Proportion of	Outcome 3: Strengthened	livelihoods	675 000		Deleted: 879 800
Improve communication	beneficiaries with	awareness and ownership		<u>pro 000</u>		Deleted: the population
on and the evidence	enhanced knowledge	of adaptation and climate	population aware			Deleted: applying
base for <mark>good practices</mark> in climate adaptive	on climate adaptive practices in traditional	risk reduction processes at local level	of predicted adverse impacts of			Deleted: oasis management
management of traditional oases	oases		climate change. and of appropriate			Deleted: targeted communities reporting environmental benefits
(Component 3)			responses			Deleted: adaptation
Project Outcome(s)	Project Outcome Indicator(s)	Fund Output	Fund Output Indicator	Grant Amount (USD)		Deleted: Strengthened governance for
1.1. Capacity of national, and sub-national institutions strengthened	Number of people with enhanced capacity for climate	<u>capacity of national and</u> sub-national centres and	2.1. <u>1.</u> No. of staff trained to respond to, and mitigate	(03D) 		Deleted: Number of tools or products developed or revised to enhance national systems contributing to zero hunger and other SDGs as part of WFP capacity strengthening
through plan development and training to promote climate adaptative	<u>adaptive oasis</u> ecosystem management	networks to respond rapidly to extreme weather events	impacts of, climate, related events (by gender)			Deleted: Output 4.0: Vulnerable development sector services and infrastructure assets strengthened in response to climate change impacts, including variability
management of oasis ecosystems						Deleted: 2
2.1. Improved capacity	Number of people	Output 8.0: Viable	Indicator 8.1. No.	<u>1 570 000</u>		Deleted: targeted institutions with increased capacity
for efficient and climate- smart management of	benefiting from innovative climate	innovations are rolled out, scaled up, encourages	<u>of innovative</u> adaptation			Deleted: 532 500
water, biodiversity, and	adaptation practices	and/or accelerated	practices, tools			Deleted: minimize exposure
agricultural resources			and technologies			Deleted: variability risks
			<u>accelerated.</u> scaled-up and/or			Deleted: type, sector and scale)
2.2. Livelihoods	Number of assets	Output 6.0: Targeted	replicated 6.1.1, No. and type	<u>1 750</u> 000		Deleted: Enhanced livelihoods for oasis communities through more efficient agrosystems
enhanced through	built, restored or	individual and community	of adaptation			Deleted: people benefiting from
income diversification, market access, and	maintained by targeted households	livelihood strategies strengthened in relation to	assets created or			Deleted: .
	and communities, by	climate change impacts,	support of			Deleted: 920
oases communities	type and unit of	including variability	individual or			Deleted: (tangible and intangible)
	<u>measure</u>		community livelihood			Deleted: climate adaptation practices facilitated by WFP's risk management activities

Page **45** of **54** 



#### **B.** Management arrangements

The proposed project will be executed over a <u>four</u>-year period <u>by</u> the <u>Tunisian Ministry</u> of Environment (MoEnv; The Ministry), through the National Coordination Unit on Climate Change (UGPO-CC), in collaboration with the World Food Programme (WFP).

# Implementing Entity (MIE)

WFP is submitting this project as an accredited Multilateral Implementing Entity (MIE) for the AF. In its capacity as MIE, WFP will be in charge of the project cycle management, overseeing overall project progress, including financial oversight, monitoring and evaluation support, as well as technical backstopping and reporting to the AF. At the national level, the project will be coordinated through support of the WFP Tunisia Country Office. Additionally, technical support will be provided as required by the WFP Regional Bureau in Cairo, and WFP Headquarters in Rome, Italy.

# Executing Entity (EE)

The Executing Entity (EE) will be the Ministry of Environment, the Government entity responsible for management of the national climate change agenda in Tunisia. Through the coordination function of the UGPO-CC, the Ministry will be responsible of effective and efficient delivery of the project outputs and ensuring objectives and outcomes are achieved as per the project document. In this regard, the Ministry will coordinate and collaborate with other governmental bodies and non-governmental organizations at the national, regional/governorate, and delegation/district levels for the implementation of the Project activities. The following are some of the entities identified as key partners and potential members of the project's National Steering Committee: Ministry of Local Development, Ministry of Tourism, Ministry of Agriculture and Water Resources, Ministry of Social Affairs, Ministry of Cultural Affairs, Ministry of Vocational Training and Employment, in addition to partner community-based organizations (CBOs) and private sector in the oases of the Tozeur

# Project Management Unit (PMU)

Page 46 of 54

Deleted: five

**Deleted:** in collaboration between the World Food Programme (WFP) and

Deleted: Additional

# Deleted: The Ministry will lead the

implementation of Component 1 of the Project to establish the mechanisms and organizational structures for climate-adaptive, sustainable and inclusive management of oases ecosystems in Tozeur. While in implementing Components 2 and 3, the Ministry will coordinate with regional and local offices of concerned ministries and authorities to deliver the proposed interventions. In addition to WFP's principal role as MIE, the Executing Entity (EE) requested WFP to also provide Direct Project Services (DPS) in the form of managing the procurement, administration and financial management functions required for project execution. ¶

Upon receipt of funding, the Project will set up a Project Management Unit (PMU) to manage all execution responsibilities and be responsible for the progress reporting on all field-level activities. The PMU will be tasked with the day-to-day operations and management of the Project activities under the direct supervision of the National Project Manager (PM). A fulltime PM will be hired and will be supported by Project Regional Coordinator (PRC) and a team for administration and financial matters. To ensure strong coordination and close interaction with both national level discussions and filed-level execution, the PMU will operate at two levels. The PM will be stationed in the Capital for close liaison with the national governmental agencies and other stakeholder partners present there. At the regional/governorate level, the PMU will be established, and operations will be coordinated by the PRC and will have their office located in Tozeur Governorate. As part of the proposed governance mechanism for oases ecosystems management and to enhance community-level ownership of project activities. Project Field Facilitators will be hired in each of the five delegations/districts in Tozeur Governorate from its residents. These coordinators will be assigned the responsibility of facilitating the communication and direct interaction with local cooperating partners (CPs) and beneficiaries on behalf of the PMU. The PMU will solicitate consultancy services and technical expertise for specialised support to initiation and implementation of the Project activities (in addition to M&E, gender, and environmental and social safeguards).

#### **National Steering Committee**

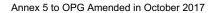
The National Steering Committee (NSC) will constitute representation from the concerned ministries and Government authorities to provide overall guidance and policy support to the Project execution. The NSC and the PMU functions will be supported by the establishment of a Sub-technical Secretariat, affiliated from the NSC and composed of nominated technical experts from Government entities, universities, and research institutions. The role of the Sub-technical Secretariat of the NSC will be to provide specialized advice on technical issues and specific technicalities to support the PMU on ensuring technical soundness of the project interventions.

#### Local Project Committee

The Local Project Committee (LPC) will include representatives of different local authorities at delegation/district level, as well as Community-based Organizations (CBOs) and other representatives from the supported communities. The LPC aims to strengthen community ownership and participatory planning through supporting continuous engagement and open communication channels between the PMU and Project Field Facilitator(s) and the beneficiaries receiving direct and indirect support through the project activities. The proposed project's governance structure, including flow of funds and reporting lines, is shown below in Figure 12.

Deleted: 5

Deleted: Figure 13



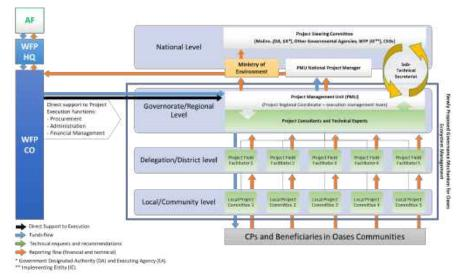


Figure 12. Organogram showing project governance and execution structures.

# PART IV: ENDORSEMENT BY GOVERNMENT AND CERTIFICATION BY THE IMPLEMENTING ENTITY

# A. Record of endorsement on behalf of the government<sup>104</sup>

Provide the name and position of the government official and indicate date of endorsement. If this is a regional project/programme, list the endorsing officials all the participating countries. The endorsement letter(s) should be attached as an annex to the project proposal. Please attach the endorsement letter(s) with this template; add as many participating governments as possible if a regional project/programme:

Taoufik Sayadi	Date: July 18th, 2023
Senior Engineer, Head of Division,	
Ministry of Environment	

#### **B. Implementing Entity certification**

Provide the name and signature of the Implementing Entity Coordinator and the date of signature. Also provide the project contact person's name, telephone number and email address.

Page 48 of 54

Adaptation Fund Board, and preva Nationally Determined Contributio 23) and subject to the approval by project/programme in compliance Policy of the Adaptation Fund and	In prepared in accordance with guidelines provided by the ailing National Development and Adaptation Plans (Tunisia's on 2021, and National Climate Change Adaptation Plan 2021 of the Adaptation Fund Board, <u>commit to implementing the</u> with the Environmental and Social Policy and the Gender I on the understanding that the Implementing Entity will be fu le for the implementation of this project/programme.
Raoul Balletto	want hilland
Country Director	State and
WFP Tunisla	P (1/ P M(2))
Signature	
orginature	ROYAN BLITTER AND THE AND
Implementing Entity Coordinator	C. L. C. Hand and And C. C. C.
Date: August 1st. 2023	Tel, and email
	+216 56 27 57 57
	raoul.balletto@wfp.org
Project Contact Person: Hazar Belli	
Tel. and Email:	
+216 98 572 022	
hazar.belli@wfp.org	

Page **49** of **54** 

# **ANNEX 2: LETTER OF ENDORSEMENT**

REPUBLIC OF TUNISIA

MUNISTRY OF ENVIRONMENT





# Letter of Endorsement by Republic of Tunisia

Tunis, the 18 July 2023

To: The Adaptation Fund Board c/o Adaptation Fund Board Secretariat Email: Secretariat@Adaptation-Fund.org Fm: 202 522 3240/5

Subject: Endomement for the Project Concept Note « Strengthening adaptive capacity and livelihood security in the most vulnerable cases of the Governate of Tozeur »

In my capacity as designated authority for the Adaptation Fund in Tunisin, I confirm that the above national project concept note is in accordance with the government's national priorities in implementing adaptation activities to reduce adverse impacts of, and risks, posed by climate change in Tunisia.

Accordingly, I am pleased to endorse the above project concept note with support from the Adaptation Fund. If approved, the project will be implemented by World Food Program (WFP), and executed by the Ministry of Environment.

Sincerely,

National Focal point for the Adaptation Fund

#### Taoufik Sayadi

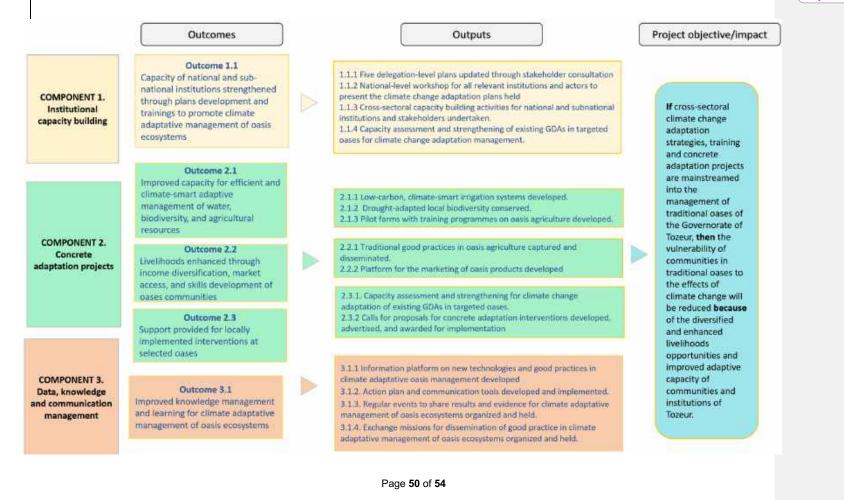
Senior Engineer, Head of Division, Ministry of Environment



Page 51 of 54



Deleted: ¶ <object>



1 Nations Online. (2023). Political map of Tunisia. [Online]. Available: https://www.nationsonline.org/oneworld/map/tunisia-political-
<sup>2</sup> National Institute of Statistics. (2021). Tunisia Socioeconomic Database. [Online]. Available: http://census.ins.tn/en/recensement
<sup>3</sup> Country Insights. 2022. United Nations Development Programme
<sup>4</sup> Climate Risk Profile: Tunisia (2021): The World Bank Group.
<sup>5</sup> Climate Risk Profile: Tunisia. 2021. The World Bank Group.
<sup>6</sup> FAO: Water efficiency, productivity and sustainability in the MENA regions (WEPS-NENA).
Available at: https://www.fao.org/in-action/water-efficiency-nena/countries/tunisia/en/ <sup>7</sup> Government of Tunisia. (2019). Tunisia's Third National Communication as part of the United Nations Framework Convention on
Government of Turnisa, (2015), Turnisa's Tind readona Communication as part of the Onited Medions Prantwork Convention of Climate Change, [Online], Available: https://unfccc.int/sites/default/files/resource/Synthese/s20Ang%20Finalise%20Turnisa, df
<sup>6</sup> Food and Agriculture Organization of the United Nations (FAO), (2017). Tunisia Country Fact Sheet on Food and Agriculture Policy
Trends. [Online]. Available: https://www.fao.org/agrifood-economics/publications/detail/en/c/1132139/
<sup>9</sup> Government of Tunisia. (2019). Tunisia's Third National Communication as part of the United Nations Framework Convention on
Climate Change. [Online]. Available: https://unfccc.int/sites/default/files/resource/Synthese%20Ang%20Finalise%20Tunisia.pdf
<sup>10</sup> Carregie Endowment for International Peace. (2021). Tunisia Facing Increasing Poverty and Regional Inequalities. [Online].
Available: https://carnegieendowment.org/sada/85654. <sup>11</sup> Zuccotti, C.V., Geddes, A., Bacchi, A., Nori, M., and Stojanov, R. (2018). Drivers and patterns of rural youth migration and its impact
2 Juccotti, C.V., Geodes, A., Baccin, A., Non, M., and Stojanov, R. (2016). Drivers and patterns of rural yourn migration and its impact on food security and rural livelihoods in Turnisia. Technical Report: Food and Agriculture Organization of the United Nations (FAO).
binood security and there investments in runnise, recurring and approximate organization of the onlined values (rAO). Migration Policy Centre, [Online]. Available: https://cadmus.eui.eu/handle/1814/53724
<sup>12</sup> Atlas from the Governorate of Tozeur. 2013. Tunisian Republic.
<sup>13</sup> United Nations Development Programme. (2023). Human Development Insights. [Online]. Available: https://hdr.undp.org/data-
center/country-insights#/ranks
<sup>14</sup> UN Women. (2023). Tunisia Country Snapshot. [Online]. Available: https://data.unwomen.org/arab-states/country/tunisia
<sup>15</sup> United Nations Development Programme. 2021. Green Climate Fund Readiness Proposal with UNDP for the Republic of Tunisia.
[Online]. Available: https://www.greenclimate.fund/document/national-adaptation-plan-advancing-risk-informed-development-and-land- use-planning-tunisia
user planning-runnsia 16 This evaluation is determined by considering: i) government effectiveness; ii) regulatory guality; and iii) rule of law.
<sup>17</sup> Percentile rank (0-100) indicates the rank of country relative to all countries in the world. A ranking of 0 corresponds to the lowest rank
and 100 is indicative of the highest rank.
<sup>18</sup> Data source: World Bank Group. (2022). Worldwide Governance Indicators. [Online]. Available:
https://info.worldbank.org/governance/wgi/
<sup>19</sup> Government of Tunisia. (2021). Updated Nationally Determined Contribution. [Online]. Available :
https://unfccc.int/sites/default/files/NDC/2022-08/CDN%20-%20Updated%20-english%20version.pdf
<sup>20</sup> Adapted from: Government of Tunisia. (2021). Updated Nationally Determined Contribution. [Online]. Available : https://unfccc.int/sites/default/files/NDC/2022-08/CDN%20-%20Updated%20-english%20version.pdf
<sup>21</sup> Ministry of the environment Tunisia. (12 Jun 2023) International conference of investment for the implementation of Tunisia's NDC.
[Online]. Available : https://cc-tunisie.com/home/conference-internationale-de-linvestissement/
<sup>22</sup> World Bank Group. (2021). Climate Risk Country Profile: Tunisia. [Online]. Available:
https://climateknowledgeportal.worldbank.org/sites/default/files/2021-04/15727-WB_Tunisia%20Country%20Profile-WEB.pdf
23 <i>Ibid.</i>
<sup>24</sup> World Bank Group. (2021). Climate Risk Country Profile: Tunisia. [Online]. Available:
https://climateknowledgeportal.worldbank.org/sites/default/files/2021-04/15727-WB_Tunisia%20Country%20Profile-WEB.pdf. 25 Ibid.
21 United States Agency for International Development (USAID). (2015). Climate Change Information Factsheet: Tunisia. [Online].
Available: https://www.climatelinks.org/sites/default/files/asset/document/Tunisia%20Climate%20Info%20Fact%20Sheet FINAL.pdf
<sup>28</sup> World Bank Group. (2021). Climate Risk Country Profile: Tunisia. [Online]. Available:
https://climateknowledgeportal.worldbank.org/sites/default/files/2021-04/15727-WB_Tunisia%20Country%20Profile-WEB.pdf.
<sup>28</sup> Acterra Consulting. (2022). Report on enhancing nature-based solutions for oasis ecosystems and agrosystems adaptation in the
Governorate of Tozeur. (Unpublished).
<sup>30</sup> United States Agency for International Development (USAID). (2015). Climate Change Information Factsheet: Tunisia. [Online]. Available: https://www.climatelinks.org/sites/default/files/asset/document/Tunisia%20Climate%20Info%20Fact%20Sheet FINAL.pdf
Available: https://www.clinitateiniks.org/sites/refault/ites/asservice/united/asservice/unite/asse
raditional cases of the Governorate of Tozeur, ACTERRA Project AFD DCP-2017-060 MS-18/CZZ2152
<sup>32</sup> Verner, D. (2013). Tunisia in a Changing Climate. Assessment and Actions for Increased Resilience and Development. The World
Bank, Washington, DC. [Online]. Available: http://hdl.handle.net/10986/13114
<sup>33</sup> United States Agency for International Development (USAID). (2015). Climate Change Information Factsheet: Tunisia. [Online].
Available: https://www.climatelinks.org/sites/default/files/asset/document/Tunisia%20Climate%20Info%20Fact%20Sheet_FINAL.pdf
<sup>34</sup> <i>Ibid.</i>
<sup>35</sup> 81% of the national annual water potential is utilized under current conditions. <sup>36</sup> Acterra Consulting, GRET, and the SUEZ Group (2021). Etudes préparatoires à l'élaboration du Plan National d'Adaptation - Volet
_Acteria Constituing, Green 1, and the SUE2 Group (2021). Etudes preparatories a relaboration of Pran National O Adaptation - Volet Sécurité Alimentaire, (Unpublished).
or Peano, C., Caron, S., Mahfoudhi, M., Zammel, K., Zaidi, H., and Sottile, F. (2021). A Participatory Agrobiodiversity Conservation
Approach in the Oases: Community Actions for the Promotion of Sustainable Development in Fragile Areas. Diversity 2021, 13, 253.
[Online]. Available: https://doi.org/10.3390/d13060253

Page 52 of 54

<sup>38</sup> Santoro, A. (2023). Traditional oases in Northern Africa as multifunctional agroforestry systems: a systematic literature review of the provided Ecosystem Services and of the main vulnerabilities. Agroforest Systems 97, 81–96. [Online]. Available: https://doi.org/10.1007/s10457-022-00789-w <sup>39</sup> Houseni, M. J. Kassout, J., Ouahrani, A. E., Mahroussi, M. E., Kadaoui, E., Sahli, A., Kadiri, M., and Ater, M. (2022). The Conservation Challenge of Traditional Agroecosystems in Morocco: The Case Study of Six Oases Agroecosystems. In: Leal Filho, W., Manolas, E., Sahli, A., Kadiri, M., Case, Sandar, S., Sahli, A., Kadiri, M., and Ater, M. (2022). The Conservation Challenge of Traditional Agroecosystems in Morocco: The Case Study of Six Oases Agroecosystems. In: Leal Filho, W., Manolas, E., Sahli, A., Kadiri, M., Case, Sandar, S., Sahli, A., Kadiri, M., Sandar, Sandar, S., Sahli, A., Kadiri, M., Case, Sandar, S (eds) Climate Change in the Mediterranean and Middle Eastern Region. Climate Change Management. Springer, Cham. https://doi.org/10.1007/978-3-030-78566-6\_10 <sup>40</sup> Deddabi, O. (2020). A Hot Spot of Olive Biodiversity in the Tunisian Oasis of Degache, P.11. [Online]. Available https://aarinena.org/wp-content/uploads/2021/06/Deddabi-et-al.-2020-A-hot-spot-of-olive-biodiversity-in-the-Tunisian-oasis-of-Degache.pdf <sup>1</sup> Santoro, A. (2023). Traditional oases in Northern Africa as multifunctional agroforestry systems: a systematic literature review of the Santoro, A. (2023). Iraditional cases in Northern Ainca as multifunctional agrotorestry systems: a systematic interfaure review of the provided Ecosystem Services and of the main vulnerabilities. *Agroforest Systems* 97, 81–96. [Online]. Available <u>https://doi.org/10.1007/s10457-022-00789-w</u>
 Bennoussa, H., et Kadri, N., ben Aissa, N., and ben Mimoun, M. (2022). A field survey suggests changes in oasis characteristics in the Kebili region of southern Tunisia. *New Medit*, 21(5). [Online]. Available: https://doi.org/10.30682/mn2205a
 The proposed project targets traditional/natural oases only. Information regarding modern oases is presented for the purposes of comparison and in the interests of a detailed description of the landscape. <sup>15</sup> Sahaier (2010) Adapted from: Acterra Consulting. (2022). Synthesis of the Report on the Assessment of Vulnerabilities and Risks from Climate Change to the Traditional oases in the Governorate of Tozeur. (Unpublished). <sup>48</sup> Intergovernmental Panel on Climate Change. (2023). Climate Change 2022: Impacts. Adaptation and Vulnerability. Contribution of Working Group II to the Sixth Assessment Report of the IPCC. H.-O. Portner, D.C. Roberts, M. Tignor, E.S. Poloczanska, K. Mintenbeck, A. Alegría, M. Craig, S. Langsdorf, S. Löschke, V. Möller, A. Okem, B. Rama (eds.). Cambridge University Press, <sup>49</sup> Intergovermental Panel on Climate Change, V. Moler, V. Moler, A. Okem, D. Chanhade Control and Market Control of C Padpied from Assessment of Fundamentation of the Report of the Research of Fundamentation of the Research of the Report of the Research of Vulnerabilities and Risks from Climate Change to the <sup>51</sup> Acterna Consulting, (2022). Synthesis of the Report on the Assessment of Vulnerabilities and Risks from Climate Change to the Traditional oases in the Governorate of Tozeur. (Unpublished). Ibid. <sup>53</sup> Adapted from: Acterra Consulting. (2022). Synthesis of the Report on the Assessment of Vulnerabilities and Risks from Climate Change to the Traditional oases in the Governorate of Tozeur. (Unpublished). <sup>54</sup> Ibid. <sup>55</sup> The FAO defines agrobiodiversity as "the variety and variability of animals, plants and micro-organisms that are used directly or indirectly for food and agriculture, including crops, livestock, forestry and fisheries". Indirectly for food and agriculture, including crops, livestock, forestry and fisheries". <sup>16</sup> Intergovernmental Panel on Climate Change. (2023). Climate Change 2022: Impacts, Adaptation and Vulnerability. Contribution of Working Group II to the Sixth Assessment Report of the IPCC. H.-O. Pörtner, D.C. Roberts, M. Tignor, E.S. Poloczanska, K. Mintenbeck, A. Alegría, M. Craige, S. Langsdorf, S. Löschke, V. Möller, A. Okem, B. Rama (eds.). Cambridge University Press. Cambridge, UK and New York, USA. [Online]. Available: https://doi.org/10.1017/9781009325844 <sup>57</sup> Food and Agriculture Organization (FAO) of the United Nations. (2020). The State of the World's Biodiversity for Food and Agriculture. [Online]. Available: https://www.fao.org/state-of-biodiversity-for-food-agriculture/en. Servere, D. (2013). Tunisa in a Changing Climate: Assessment and Actions for Increased Resilience and Development. The World Bank, Washington, DC. [Online]. Available: http://hdl.handle.net/10986/13114 <sup>59</sup> Peano, C., Caron, S., Mahfoudhi, M., Zammel, K., Zaidi, H., and Sottile, F. (2021). A Participatory Agrobiodiversity Conservation Approach in the Oases: Community Actions for the Promotion of Sustainable Development in Fragile Areas. *Diversity* 2021, 13, 253 [Online]. Available: https://doi.org/10.3390/d13060253 <sup>60</sup> Santoro, A. (2023). Traditional oases in Northern Africa as multifunctional agroforestry systems: a systematic literature review of the provided Ecosystem Services and of the main vulnerabilities. Agroforest Systems 97, 81–96. [Online]. Available: https://doi.org/10.1007/s10457-022-00789-w

Ibid.

<sup>62</sup> Intergovernmental Panel on Climate Change. (2023). Climate Change 2022: Impacts, Adaptation and Vulnerability. Contribution of Mining Vermining Failer of Londrage (2023). Jointate Unange 2022. Impage Sources, Rodplation and Vointergenous, Confinitionation Working Group II to the Sixth Assessment Report of the IPCC. H.-O. Portner, D.C. Roberts, M. Tigor, E.S. Poloczanska, K. Mintenbeck, A. Alegría, M. Craig, S. Langsdorf, S. Löschke, V. Möller, A. Okem, B. Rama (eds.). Cambridge University Press, Cambridge, UK and New York, USA. [Online]. Available: https://doi.org/10.1017/978109825844 (P.579)
 The presented socio-economic data in this document are based on the administrative division used for 2016 census. Therefore,

Tozeur is noted to include only five delegations. However, according to provided information by the local authorities in Tozeur, the <sup>64</sup> World Bank Group. (2021). *Climate Risk Country Profile: Tunisia*. [Online]. Available: https://climateknowledgeportal.worldbank.org/sites/default/files/2021-04/15727-WB Tunisia%20Country%20Profile-WEB.pdf.

Page 53 of 54

Ibid.	
Data source: Acterra	Consulting. (2022). Report on enhancing nature-based solutions for oasis ecosystems and agrosystems norate of Tozeur. (Unpublished).
	5). Date Palm Status and Perspective in Tunisia. In: Al-Khayri, J., Jain, S., Johnson, D. (eds). Date Palm
Genetic Resources and	Utilization. Springer, Dordrecht. [Online]. Available: https://doi.org/10.1007/978-94-017-9694-1_6
<sup>9</sup> Ibid.	
<u><sup>0</sup> Verner, D. (2013). <i>Tu</i></u>	nisia in a Changing Climate: Assessment and Actions for Increased Resilience and Development. The World
	[Online]. Available: http://hdl.handle.net/10986/13114 Work Group for Indigenous Affairs. 2022. The Indigenous World 2022: Tunisia. [Online]. Available:
https://www.iwgia.org/e	n/tunesia/4644-iw-2022-tunisia.html
<sup>2</sup> Ibid.	
<sup>3</sup> Acterra Consulting. (2	2022). Report on enhancing nature-based solutions for oasis ecosystems and agrosystems adaptation in the
<u>Governorate of Tozeur. <sup>4</sup> Ibid.</u>	(Unpublished).
<u></u>	2022). Report on enhancing nature-based solutions for oasis ecosystems and agrosystems adaptation in the
Governorate of Tozeur.	(Unoublished).
<sup>'6</sup> Ibid.	
<sup>7</sup> Verner, D. (2013). <i>Tu</i>	nisia in a Changing Climate. Assessment and Actions for Increased Resilience and Development. The World
Bank, Washington, DC.	[Online]. Available: http://hdl.handle.net/10986/13114 : i) an in-depth assessment of the current and prospective vulnerability of oasis ecosystems in the Governorate
of Tozeur, with emphas	is on the main factors and components of the ecosystem (water resources, soil resources, oasis biodiversity,
	diversification of livelihoods, socio-economic vulnerabilities). Based on assessment outcomes, ii) an adaptation
plan was developed at	the level of the Governorate of Tozeur, to identify the main and common needs for people in all the oases to
strengthen their resilien	ce to the threats and impacts of climate change, in addition to iii) the development of five local climate change
adaptation plans.	2022). Report on enhancing nature-based solutions for oasis ecosystems and agrosystems adaptation in the
Governorate of Tozeur.	
	Food Programme. (2019). Guidance Note on Estimating and Counting Beneficiaries (unpublished).
<sup>31</sup> Note that not all activ	ities will be implemented in all 29 oases. Individual oases will be prioritised for certain activities based on their
respective biophysical a	and socioeconomic contexts, as well as their climate risk profiles. The Fully Developed Proposal for the project
will specify which oases	have been prioritised for each activity. Determined Contribution (NDC) 2021 [Online]. Available: https://unfccc.int/sites/default/files/NDC/2022-
	ed%20executive%20summary.pdf
<sup>83</sup> For Tozeur delegatio	n, not at the governorate level.
<sup>34</sup> Such as the Lab Oas	is foundation.
<sup>35</sup> Direct project benefic	iaries include the total number of smallholder farmers in the 29 traditional oases of the Governorate of Tozeur.
	aries comprise the total population of the five delegations within the Governorate of Tozeur. rd. (2013). Environmental and Social Policy. [Online]. Available: https://www.adaptation-fund.org/wp-
	9/Environmental-Social-Policy-approved-Nov2013.pdf
	d. (2021). Gender Policy and Action Plan of the Adaptation Fund. [Online]. Available:
https://www.adaptation-	fund.org/wp-content/uploads/2016/04/OPG-Annex-4_GP-and-GAP_approved-March2021pdf-1.pdf
	rd. (2022). Updated Gender Guidance Document for Implementing Entities on Compliance with the Adaptation
	nline]. Available: https://www.adaptation-fund.org/document/updated-gender-guidance-document-for-
<sup>39</sup> The alignment with c	n-compliance-with-the-adaptation-fund-gender-policy-2/ puntry development strategies and plans is not exhaustive in the interests of reducing the length of the CN:
however, an unabridge	d version will be presented during the fully developed proposal phase.
90 The Tunisian Constitution	ution of 2022. [Online]. Available : http://www.iort.gov.tn/WD120AWP/WD120Awp.exe/CTX_6992-61-
uRDFGRXncA/Constitu	tionNew/SYNC726695577
"National Ecological T	ransition strategy [Online]. Available:
https://www.environnen 92 Tunisia's Nationally F	nent.gov.tn/fileadmin/Bibliotheque/SNTE/SNTE_version_An.pdf Determined Contribution (NDC) 2021 [Online]. Available: CDN - updated executive summary.pdf (unfccc.int)
<sup>33</sup> Tunisia's 4th Nationa	I communication as part of UNFCCC [Online]. Available: https://unfccc.int/sites/default/files/resource/Tunisia-
4th%20National%20Co	mmunication.pdf
	nge Strategy for Tunisia (NCCS) 2012 [Online]. Available: https://cc-tunisie.com/wp-
	4/Strategie-Nationale-CC-2012.pdf
Strategie de L <sup>6</sup> Tunisia - National Dr	Développement Durable des Oasis en Tunisie-2015 [Online] Available : https://scid.tn/images/2020/3_1_oasis.pdf pught Plan, 2020 [Online] Available:
	tes/default/files/country profile documents/Drought Management Plan Tunisia Final.pdf
<sup>7</sup> Refer to Part II. Secti	on K for further detail on the project's anticipated environmental and social risks.
<sup>18</sup> Not yet ratified by Pa	rliament. [Online] Available:
https://environnement.g	ov.tn/fileadmin/Bibliotheque/Projet_Code_Environnement/projet_code_environnement_fr.pdf
C GDAs: Groupements	de Développement Agricoles. In English: Agricultural Development Groups. f stakeholder needs will be presented during development of the Funding Proposal.
<sup>101</sup> 81% of the national	annual water potential is utilized under current conditions.
<sup>102</sup> Refer to Part II, Sect	ion H for full details of the consultative process.
<sup>03</sup> Climate change and	Tunisia's Tozeur oases; an opportunity to boost women's leadership and economic activity
	ignate and communicate to the sematariative authority that will endorse on behalf of the national government

Page 2: [1] Deleted	Aya SALAH	26/03/2024 16:49:00	
۷			
Page 11: [2] Deleted	Aya SALAH	26/03/2024 16:49:00	
<b>V</b>			
Page 12: [3] Deleted	Aya SALAH	26/03/2024 16:49:00	
<b>v</b>			
Page 14: [4] Deleted	Aya SALAH	26/03/2024 16:49:00	
Page 16: [5] Deleted	Aya SALAH	26/03/2024 16:49:00	
Page 17: [6] Deleted	Aya SALAH	26/03/2024 16:49:00	
<b>v</b>			
Page 20: [7] Deleted	Aya SALAH	26/03/2024 16:49:00	
<b>v</b>			
-			
Page 20: [8] Deleted	Aya SALAH	26/03/2024 16:49:00	
<b>v</b>			
Page 21: [9] Deleted	Aya SALAH	26/03/2024 16:49:00	
▼			
Page 21: [10] Deleted	Aya SALAH	26/03/2024 16:49:00	
<b>V</b>			
Dage 21, [11] Deleted	Anna CAT ATT	26/02/2024 16.40.00	
Page 21: [11] Deleted	Aya SALAH	26/03/2024 16:49:00	
<b>v</b>			
Page 26: [12] Deleted	Aya SALAH	26/03/2024 16:49:00	
	•		
Page 32: [13] Deleted	Aya SALAH	26/03/2024 16:49:00	

Page

e 34: [14] Delet	ted Aya SAL	AH 26/03/2024 16:49:00
	<u>Analysis and</u> key findings	These consultations were particularly enriching because, although other consultations had already taken place, over time and in view of the changing priorities of the communities, it was realized that some activities needed to be changed. For this reason, a revised logframe is included in this version of the concept note.
		The participants in the workshop and FGDs discussed about A) main sources of livelihoods and decision-making over HH and communal resources; B) participants' perception of impact of climate change; and C) consultation on proposed project components and expected outcomes, taking into consideration the potential of target group(s) and environmental and social risks.
		Key findings: <u>- The participants agreed that most HHs in the region</u> depend on agriculture and ecotourism for income.

Every HH has someone who does farming and animal
husbandry, while ecotourism helps HHs who have low
oasis productivity or developed tourism value chains.
The main income sources for the FGDs communities
were date farming and handicrafts linked to tourism.
However, these activities suffered from the drop in
tourism due to political, health and climate crises. The
traditional oases have a three-level system of date
trees, crops and shrubs, and herbs or livestock. This
system aims to increase productivity, profitability and
sustainability by creating diversity and resilience.
<ul> <li>Farmland management mainly depends on whether</li> </ul>
the household is headed by a woman or a man.
However, participants, both men and women,
reported that agriculture remain a male-dominated
business. The attitudes towards women's involvement
in agricultural land management varied from family to
family in the same oasis.
<ul> <li>The oases ecosystem supports people's livelihoods</li> </ul>
through the simultaneous provision of different
products, services and materials. In addition to having
ecotourism and aesthetic value. The participants
reported high perception of the high vulnerability of
their oasis systems to impact of the climate change on
the system ability to natural resources and services
necessary to their dependant livelihoods. This is
observed in agricultural production, eco-tourism,
handicrafts and traditional activities
<ul> <li>Participants noted how climate change, combined</li> </ul>
with the 2011 revolution, COVID-19 and the Ukraine
crisis, is driving a change in income opportunities in
the oases. Main climatic risks highlighted were the
increasing frequency of extreme weather events; and
water scarcity,
Communities reported their main concerns for the     port 6 years are about avtreme heat during summer
next 6 years are about extreme heat during summer,
water scarcity, level of food security, emerging
diseases due to climate change, and migration of the
youth to the north for income opportunities.